Intensive Level Survey & Evaluation

OSSEO WATER TOWER



City of Osseo, Minnesota June 23, 2015

This project has been financed in part with funds provided by the State of Minnesota through the Minnesota Historical Society from the Arts & Cultural Heritage Fund.

This report was made possible in part by the people of Minnesota through a grant funded by an appropriation to the Minnesota Historical Society from the Arts & Cultural Heritage Fund. Any views, findings, opinions, conclusions, or recommendations expressed in this report are those of the author and do not necessarily represent those of the State of Minnesota, the Minnesota Historical Society, or the Historic Resources Advisory Committee.

Intensive Level Survey & Evaluation

1915 OSSEO WATER TOWER

415 Central Avenue Osseo, Hennepin County, Minnesota

Completed for the

City of Osseo, MN

June 23, 2015

Completed by

AKAY Consulting Alexa McDowell, Architectural Historian

TABLE OF CONTENTS

1.0	ABSTRACT	page 01
2.0	RESEARCH DESIGN AND METHODOLOGY2.1 Objectives2.2 Methodology	page 04 page 04 page 04
3.0	PROJECT SUMMARY3.1 Introduction3.2 Property Description	page 05 page 05 page 06
4.0	 THEMATIC RESEARCH AND BIBLIOGRAPHY 4.1 Historical Background - Osseo, Minnesota 4.2 The Hemispherical Bottom Type 4.3 Bibliography 	page 11 page 11 page 15 page 19
5.0	SURVEY RESULTS/STATEMENT OF SIGNIFICANCE5.1 Survey of Hemispherical Water Towers5.2 Statement of Significance	page 20 page 20 page 26
6.0	RECOMMENDATIONS	page 27

LIST OF FIGURES

FIGURE 01. USGS 7.5 Minute Topographic Map, Osseo Quad, 1980	page 02
FIGURE 02. Aerial Site View – 2015	page 03
FIGURE 03. Photograph – Site View – 2015	page 07
FIGURE 04. Photograph – Site View – 2015	page 07
FIGURE 05. Photograph – Osseo Water Tower – 2014	page 08
FIGURE 06. Historic Image – ca.1920	page 08
FIGURE 07. Photograph – Osseo Water Tower – 2014	page 09
FIGURE 08. Photograph – Osseo Water Tower – Detail - 2014	page 10
FIGURE 09. Photograph – Osseo Water Tower – Detail - 2014	page 10
FIGURE 10. Historic Plat – Osseo, MN – 1873	page 11
FIGURE 11. Historic Plat – Osseo, MN – 1913	page 13
FIGURE 12. Historic Image – Osseo Water Tower – ca.1916	page 14
FIGURE 13. Osseo Water Tower Design Plans – 1915	page 17
FIGURE 14. Osseo Water Tower Design Plans – Tank - 1915	page 18
FIGURE 15. Table of National Register Listed Hemispherical WTs	page 20
FIGURE 16. Brandon, Minnesota Water Tower – 2012	page 22
FIGURE 17. Map of Hemispherical Tower Within 50 Miles of Osseo	page 22
FIGURE 18. Table of Hemispherical Towers Within 50 Miles of Osseo	page 23
FIGURE 19. Map of Extant Hemispherical Towers Within 50 Miles	page 23
FIGURE 20. Table of Hemispherical Towers 50-100 Miles From Osseo	page 24
FIGURE 21. Cold Spring Hemispherical Under Construction - undated	page 24
FIGURE 22. Table of Hemispherical Towers 100+ Miles From Osseo	page 25
FIGURE 23. Kerkhoven Hemispherical – undated	page 25

APPENDICES

- Draft Research Design
 Site Form
 Typologies
 Table of Minnesota Water Towers Surveyed
 Project Press

1.0 ABSTRACT

An intensive level survey and evaluation of the 1915 Osseo Water Tower located at 415 Central Avenue in Osseo, Minnesota was undertaken for the purpose of determining whether the structure is eligible for listing on the National Register of Historic Places. The project involved evaluation of the water tower, which is situated on a small, paved site (less than one-acre) adjacent to the Osseo City Hall. No additional historical resources remain adjacent to the tower

The survey looked specifically at the hemispherical type of water tower, of which the 1915 Osseo tower is an example. Because the establishment of a water system is a typical milepost in the evolution of communities across the state of Minnesota, it was anticipated that the water tower would have a significant place in the history of the city's growth and development – in that historic association, any historic water tower should be evaluated for National Register eligibility under Criterion A. That the water tower is a commonplace structure in Minnesota communities complicates the process of making a case for National Register eligibility. As a result, the intensive level survey and evaluation directed considerable effort at identifying Minnesota's hemispherical towers, both non-extant and extant. In this way, one can best understand the significance of the Osseo Water Tower as a representative of a specific water tower type.

The work to identify hemispherical water towers was undertaken in a variety of ways including a driving survey, Google image search for current towers, satellite maps, an Internet search for historic images, and telephone interviews with City offices. Particular emphasis was paid to incorporated communities located within 50-miles of Osseo. Generally speaking, that radius is dominated by the Minneapolis-St. Paul metropolitan area on the east and by a more rural landscape to the west.

The 1915 Osseo Water Tower was the first of two towers constructed by the City – the second (ca.1955) being of the double ellipsoidal type. The 1915 tower, sited in a prominent position adjacent to the City Hall, was a central component of the city's original water system through the time of its decommissioning. The present survey indicates that the Osseo Water tower stands as only one of five historic hemispherical towers in a 50-mile radius; at one time there having been at least eleven towers of that type within 50 miles.

Given the clear and significant association of the 1915 water tower to the historic of growth and development in Osseo and the increasing rarity of the hemispherical form, the Osseo Water Tower at 415 Central Avenue is considered eligible for listing on the National Register of Historic Places. Recognition of the significance of the Osseo Water Tower is particularly important at this time because, like the Metropolitan area as a whole, the city of Osseo is expanding with some rapidity. As this survey makes clear, historic water towers are commonly replaced by towers with the larger capacities required to serve an expanding population. In addition, the expense associated with retaining a decommissioned tower, often including abatement of lead paint, can be daunting to a City government. For these reasons, the risk to the Osseo Water Tower is clear and present. It is the recommendation of the 1915 Osseo Water Tower.

A report of findings is on file with the City of Osseo, MN and in the Minnesota State Historic Preservation Office, St. Paul, MN.

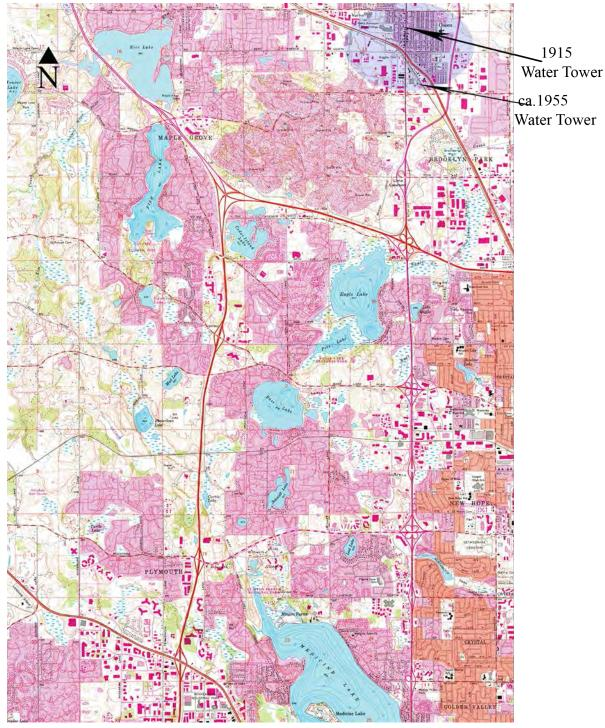
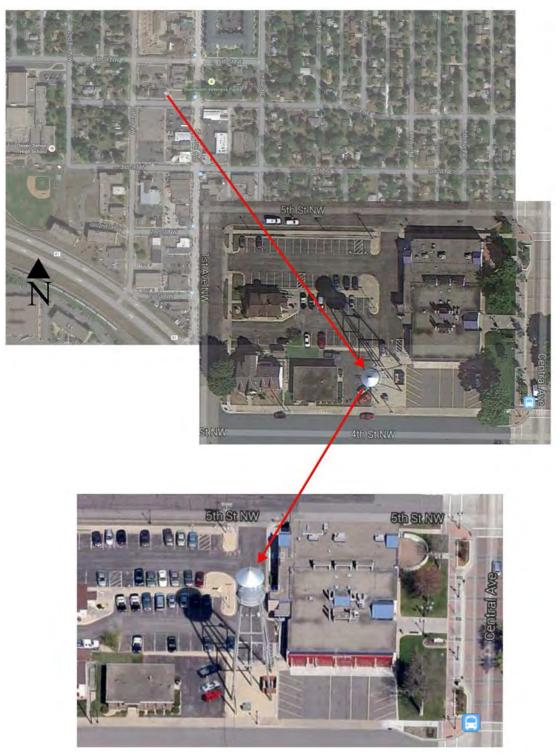


FIGURE 1. USGS 7.5 Minute Topographic Map – Osseo Quad - 1980

(SOURCE: http://store.usgs.gov/. Accessed 01/15/2015.)

The locations of Osseo's two water towers are indicated.

FIGURE 2. Aerial Site View – 2015



(SOURCE: www.maps.google.com. Accessed 02/25/2015).

The location of the 1915 Osseo water tower is indicated.

2.0 RESEARCH DESIGN AND METHODOLOGY

2.1 Objectives

The purpose of the intensive level survey and evaluation of the 1915 Osseo Water Tower was to determine if the structure is eligible for listing in the National Register of Historic Places. The survey evaluated the tower itself, with no associated buildings or structures being extant.

In 2012 this firm successfully nominated the Elk River Water Tower (1922) to the National Register; the work of that process formed the outline for evaluation of the Osseo tower. Like the Elk River water tower, that at Osseo is an example of a hemispherical bottom constructed by the Minneapolis Steel & Machinery Co., although the Osseo Tower pre-dates that at Elk River by 7 years. The Elk River water tower is locally significant under Criterion A in association with the history of community growth and development in the village of Elk River. The tower is also locally significant under Criterion C as an example of a representative form of water tower that, although prevalent from the late 1890s-ca.1940, is quickly disappearing as community populations outgrow the limited holding capacity of the early tanks.

The intensive level survey of the Osseo water tower investigated the case for eligibility under Criterion A relevant to the structure's association with the history of Osseo's growth and development. As a catalyst for growth, it is typical that the establishment of public utilities had a significant impact on a community's ability to grow and prosper. Understanding the factors at play in establishing a water-works system, the process undertaken, and the resulting impact provides an important understanding of the water tower's place in the town's history.

The survey also investigated the case for eligibility under Criterion C as an example of a representative property type – the hemispherical bottom. As a structure that was once commonplace in Minnesota, it was important to establish how rare the form is today.

2.2 Methodology

To investigate the case for National Register eligibility under Criterion A the primary research, conducted by principal investigator Alexa McDowell, focused on the history of the development of the Osseo water-works system, of which the tower was the key component. City records were the primary sources for that information. Contextual support was provided by a variety of resources including National Register nominations, South Dakota's statewide survey of water towers, and various relevant historical texts.

In the work of investigating eligibility under Criterion C, undertaken by principal investigator Alexa McDowell, the survey utilized the historical context and typologies developed in the Elk River tower nomination. Most important to the case for eligibility under Criterion C, the Osseo survey and evaluation involved a systematic identification and analysis of municipal water towers of the same form within a specified radius – the previous National Register nominations of Minnesota water towers (including the Elk River tower) having done little to address the question of how many hemispherical water towers once existed in Minnesota and how many of those remain.

To that end, a survey area of 50-miles surrounding Osseo was investigated – the goal being the identification of municipally owned, hemispherical water towers, extant and non-extant. The identification process was undertaken using multiple methods.

1. Driving survey.

A driving survey was conducted of the portion of the survey area lying within the metropolitan area and of the primary roadways (e.g. MN-10) of the non-metro area within the 50-mile radius.

2. Online search of historic images.

Multiple sources (both scholarly and non-scholarly) have image collections online. An online search for historic images of hemispherical towers provided one source for identifying towns that historically utilized hemispherical towers. Follow-up was then undertaken to determine which of the historic towers are extant.

3. GoogleEarth search.

An online aerial search for towers in towns located within the survey area was used to confirm the presence of or lack of an historic water tower.

4. City contact.

Phone calls to city offices were made to confirm the findings of the previous methods – particularly in the case when historic images document the utilization of a hemispherical tower.

All findings were recorded in a table, with those directly relevant to the case for significance at Osseo incorporated into the report text.

3.0 PROJECT SUMMARY

3.1 Introduction

The project involved an intensive level survey and evaluation of the Osseo Water Tower for the purpose for determining National Register eligibility. To that end, contextual research was conducted to place the role of the water tower within the story of Osseo's growth and development. Further, investigation into the occurrence and retention of the hemispherical bottom water tower within a 50-mile radius surrounding Osseo was conducted in order to properly evaluate the rarity of this representative property type.

The project was undertaken with the support of the City of Osseo utilizing funds provided by the State of Minnesota through the Minnesota Historical Society from the Arts & Cultural Heritage Fund.

The project was made possible by the dedicated support of Kathleen Gette and members of the Osseo Heritage Preservation Committee who are responsible the successful application for grant funding. The project was widely promoted by Gette who established the "Save the Osseo Water Tower" Facebook page and solicited media coverage from a variety of metro-area outlets. Her

efforts have contributed significantly to a strong level of local and area support for the tower's preservation and rehabilitation.

3.2 *Property Description*

The community of Osseo, Minnesota is located in northwestern Hennepin County, near the northwest edge of the Minneapolis metropolitan area (Figure 1). The city is situated between the cities of Brooklyn Park on the east and Maple Grove on the west, carrying an historic association with each. The original town of Osseo (including the site of the water tower) is currently wedged between Highway 169, which runs north to south from Minneapolis on the south, and MN-81, which runs diagonally on the west edge of town. The route of the historic Jefferson Highway runs north to south along Central Avenue, bisecting the community.

The 1915 Osseo Water Tower is sited on a .75-acre parcel of city property in the northwest corner of the intersection of Central Avenue and 4th Street NW. The parcel is located on the west side of Central Avenue (Jefferson Highway), across Central Avenue from Boerboom Veterans Park. A 1967 building housing City Hall, the public library, and the fire department is located immediately to the east (Figure 2). A mid-twentieth century, one-story commercial building is situated on the west.

The water tower site is fully paved, the tower pad adjoining parking areas associated with the City property and with the commercial building on the west. With the exception of a small lawn north of the commercial building and the planted parking strip in front (east) of the City Hall, the entire block upon which the Osseo Water Tower is sited has been paved. The tower has an approximate 30-foot setback from 4th Street NW on the south.

The Osseo Water Tower is situated at the north end of the city's historic downtown commercial area, which stretches along the historic route of the Jefferson Highway, three and a half blocks south from the water tower to MN-81. A cross-section of commercial, governmental and residential properties are located in the immediate vicinity of the tower site (Figure 3-4). By-inlarge, these properties post-date the water tower, with a number dating to the recent past – this is particularly true north of the tower property where large-scale residential development is underway.

The 1915 Osseo Water Tower features a cylindrical, riveted-steel tank with a suspended, hemispherical bottom. A riveted, conical roof with a finial caps the tank, which is encircled by a girder balcony stiffener (Figure 7). The 50,000-gallon tank is elevated on a four-post, lattice-girder trestle tower that rises to 127-feet, 4-inches. Diagonal tie rods provide additional stability to the tower. The tower's four posts are riveted to a poured-concrete pad. An 8-inch standpipe connects the tank with the underground water system; it is bolted at the base to the concrete pad. A steel plaque reading "1915 Minneapolis Steel and Machinery Co Builders Minneapolis Minn." is riveted to the tower's northeast leg. A caged access ladder rises on the same leg of the tower from a point just above the plaque to the roof peak.

The Osseo Water Tower is currently painted silver with the city name appearing in black, block lettering (Figure 8). Typically, hemispherical water towers of a similar construction period were painted silver (both tower and tank) with a red roof and black lettering. Because it is in black and

white, an historic image of the Osseo Water Tower neither confirms nor refutes that as the historical scheme.

FIGURE 3. Photograph – Site View - 2015



(SOURCE: AKAY Consulting, January 21, 2015)

View of the water tower site, looking east along 4th Street NW from near 2nd Avenue NW.

FIGURE 4. PHOTOGRAPH – SITE VIEW - 2015



⁽SOURCE: AKAY Consulting, January 21, 2015)

View of the water tower site, looking west along 4th Street NW from near 1st Avenue NE.

FIGURE 5. PHOTOGRAPH – 2014



(SOURCE: AKAY Consulting - May 28, 2014)

View of the 1915 Osseo water tower, looking northwest from near the intersection of Central Avenue and 4th Street NW. Although now housed in a 1967 building, the Fire Department and City Hall (seen here) remain physically associated with the historic water tower.



FIGURE 6. HISTORIC IMAGE – Undated

(SOURCE: 100 Year History of the City of Osseo, 69.)

In this view of the historic City Hall/Fire Department looking southwest from Central Avenue, the legs of the 1915 Osseo Water Tower are in view behind the building.

FIGURE 7. PHOTOGRAPH – 2014



(SOURCE: AKAY Consulting - May 28, 2014)

The Osseo Water Tower is a riveted-steel, hemispherical tank on four lattice legs. The tower, constructed by the Minneapolis Steel and Machinery Co. in 1915, rises to a height Of just over 127-feet with a 50,000-gallon holding capacity.

FIGURE 8. PHOTOGRAPH – 2014



(SOURCE: AKAY Consulting - May 28, 2014)

In this view, the riveted plates of the tank are visible. The "X" design of the balcony stiffener differentiated towers constructed by Minneapolis Steel from those of its competitors.

FIGURE 9. PHOTOGRAPH – 2014



(SOURCE: AKAY Consulting – May 28, 2014)

This plaque, bolted to the tower's northeast leg, documents construction. The plaque reads, "1915 Minneapolis Steel and Machinery Co Builders Minneapolis Minn."

1915 OSSEO WATER TOWER

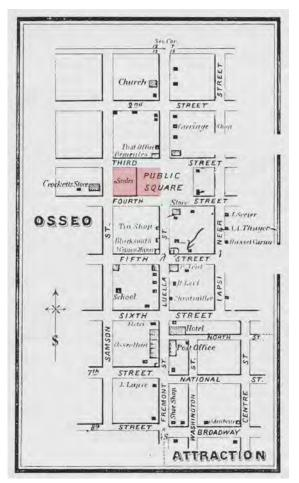
Intensive Level Survey and Evaluation

4.0 THEMATIC RESEARCH AND BIBLIOGRAPHY

4.1 Historical Background: Osseo, Minnesota

In July of 1852, Pierre Bottineau and his companions arrived on the prairie in the vicinity of what became Osseo exclaiming, "This is Paradise." Within a short period, others settled on "Bottineau Prairie" and soon established the necessities for survival and subsequent growth. Warren Sampson opened a general store and post office in 1854. In 1856 the settlement, first known as Palestine, was renamed Osseo and platted. Local histories suggest that Osseo is a Native American name, "Waseia," meaning "there is light" or, more commonly, "son of the evening star." Further speculation about the source of the city's name connects it to poet Henry Wadsworth Longfellow who mentions Osseo in the well-known poem of Indian legends, "The Song of Hiawatha" (*100 Year History*, 6).

FIGURE 10. HISTORIC PLAT - 1873



(SOURCE: Map of Hennepin County, Minnesota, 1873)

Osseo, which was platted in 1856, was laid out in a linear fashion with a public square as a central feature. Subsequent to this map, the public square was reconfigured, with a park remaining on the west half of the block on the east side of Luella Street (now Central Avenue). The highlighted block marks the location where the City Hall and water tower were constructed.

Originally governed by the townships of Brooklyn and Maple Grove, on February 24, 1875 Osseo was incorporated as a Village by an act of the state legislature (*100 Year History*, 6). The Common Council was then established with a composition of a president, three councilmen, a recorder and a treasurer. The first Council was sworn in on March 19, 1875 (Village Council Minutes, 62).

The fledgling community continued to grow with French, Canadians, Germans, and Native Americans settling there. With an increased population came the establishment of additional businesses and services. Many in the area relied on the success of potato farming, which impacted both the rural and city community. Histories indicate that as many as 100 carloads of potatoes were shipped by rail to the metropolitan area. A starch factory was constructed in town, which benefited area farmers, particularly in seasons when abundant crops lowered market prices in Minneapolis. At those times, the factory processed an average of 10,000 pounds of crude starch daily and employed 20 men. The encroachment of the metropolitan area eventually pushed potato farmers out of the Osseo area (*100 Year History*, 19).

Beginning in 1914 the Osseo Village Council began to explore the costs associated with establishing electric and water service. Their intent to construct those systems resulted in a petition recorded in the minutes. The petition requested that a plan to bond in the amount of \$9,000 for an electric plant and \$11,000 for a water system be presented to the voters. A special election was set for January 12, 1915. No report appears in the minutes about the outcome of the special election (Village Council Minutes, 342).

On March 29, 1915, talk of plans to undertake the establishment of a water system in the City reappeared in the minutes of the Village Council meetings. At the March 29 meeting, Mayor Hechtman appointed a committee to arrange for "the issue and sale of the electric light and waterworks bonds" (Village Council Minutes, 351). Ordinance No. 56 (the first reading of which was undertaken at that same meeting) outlined the specifics of the plan for electrification – the bond would contract with the Minneapolis General Electric Co. for the erection and maintenance of "light poles, wires, and other fixtures in the streets, alleys, and public grounds in the Village of Osseo, MN" (Village Council Minutes, 351).

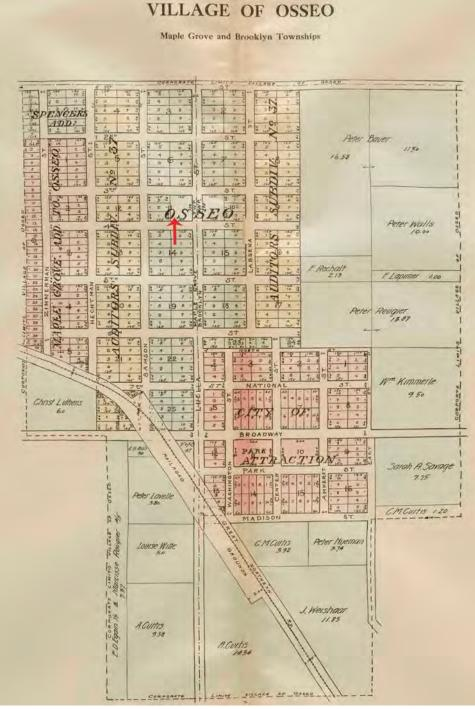
Bids for the Osseo water system were received at the May 04, 1915 council meeting. Companies that submitted proposals included the Des Moines Bridge & Iron Works (\$13,400-, not including a well), Ilstrup & Olson (\$13,750-, not including the well), C.F. Bosworth (\$14,597.39, not including a well), W.D. Lowell (\$12,983.50, not including a well), Wm. C. Foster (\$13,555-, not including a well), Pastoret Construction Co. (\$13,2488-, not including a well), Chicago Bridge & Iron Works (\$3,635-, tank only), Hill-Mauring-Whalen Co. (\$14,000-, not including a well). Other companies bid for construction of the well. Those included J.F. McCarthy, Iverson (?) Artesian Well Co., and F.J. Kapp, each pricing their services by the linear foot. The Council awarded contracts to the low bids – W.D. Lowell being awarded the tower contract and J.F. McCarthy the well contract (Village Council Minutes, 360).

Specifics of the contract required that the contractor install a Smith-Vaile pump (manufactured by the Platt Iron Works, Co. of Dayton), a Fairbanks-Morse Co. motor, Eddy valves and hydrants, and that the contractor furnish a tower and tank built by the Minneapolis Steel and Machinery Company (Village Council Minutes, 360-1).

1915 OSSEO WATER TOWER

Intensive Level Survey and Evaluation

FIGURE 11. HISTORIC PLAT – 1913



(SOURCE: Map of Hennepin County, Minnesota, 1873)

By 1913 Osseo had extended its boundaries to the east and to the south. The public square had been reconfigured, with Luella Street (which became Wilson Street in 1918 and is now Central Avenue) cut through its center. The arrow indicates the site upon which the water tower was constructed just two years later.

Completion of both the electrical plant and water system being contingent upon a successful bonding process, Osseo residents took to the polls on May 17, 1915. The formal resolution specific to the water system read:

"Resolved; by the Common Council of the said Village of Osseo, that said village establish, build, construct, and equip a public water works plant for the supply of water for public and private use in said village, and that said village borrow the sum of Fourteen Thousand Dollars (\$14,000.00) for the erection and construction of said water works plant and that for said purpose the said Village of Osseo issue it negotiable bonds in the sum of Fourteen Thousand (\$14,000) Dollars, Be it."

Results of the special election were positive. With more than 5/8s of duly qualified electors casting their ballot, the measure passed 83 to 22 (Village Council Minutes, 364-366).



FIGURE 12. HISTORIC IMAGE – ca.1916

(SOURCE: AKAY Consulting Postcard Collection)

View of the newly constructed Osseo water tower, looking northwest across Central Avenue.

Village Council minutes in the coming months record the process of paying off the bond debt, which was held by German American Bank in Minneapolis. With 28, \$500.00 bonds issued with a 6% per annum rate of interest, the City paid a total debt of \$14,670 with bi-annual payments beginning July 01, 1918 (Village Council Minutes, 378-379).

Beginning in April of 1916 city residents paid \$6.00 per year for water service.

Fire protection was an important benefit of the newly constructed water works. For many years, fire fighting in Osseo relied solely on a "bucket brigade." By 1900 residents were calling for more effect means of protecting the city from the threat of fire. In response, hand pumps were installed at critical locations. Such pumps required six men, three on each side of the pump, to create a strong stream of water. As small as the city remained at that time, a 300-foot hose reached most buildings (*100 Year History*, 72). The 1913 addition of a "No. 8, 40 gallon Chemical Engine with 50-foot of hose" at a cost to the City of \$222.50 was a decided advancement in the city's fire protection capability (Village Council Minutes, 294).

Shortly after the construction of the water works system, Council minutes record the activities related to fire protection. In September of 1915 the Council received communication from the "Department of Insurance relative to the 2% of fire insurance premiums payable to the Village each year, provided a regular fire organization was maintained" (Village Council Minutes, 389). It was the Commercial Club that called a meeting with the State Department of Insurance, resulting in the formal creation of the Osseo Fire Department. Chartered on December 10, 1915, the department had a crew of 36 men led by Chief George Heesen and Assistant Chief, George Neumann (*100 Year History*, 73). The Council supported the newly formed department, with multiple entries reflecting presentations by the Osseo Fire Department requesting equipment, etc. noted over the coming months. In February of 1916, the Council moved to purchase 500-feet of "Helmet" hose from the Eureka Fire Hose Manufacturing Co. at a cost of \$.80/foot.

Osseo's first fire truck was purchased in 1929. Where once the ringing of church bells sounded a fire alarm, the construction of the water tower eventually resulted in the location of a siren at that site (*100 Year History*, 73).

4.2 Historical Background: The Hemispherical Bottom Type

The concept of storing water at a raised elevation for the purpose of creating sufficient pressure to distribute it to a population has existed in various forms since antiquity. With the advancements of the Industrial Age and the requirements that came with the development of the railway system in America, the concept of water distribution that began with the aqueducts of Rome was transformed into the design of elevated water tanks (a.k.a., water towers). The earliest examples of water towers appeared in the U.S. in the 1880s to supply the boilers of steam engines and, when towns and cities grew up along a railroad line, water tower engineering was refined to provide fire protection and to pipe water to the growing communities. Water tower forms and scale changed through time, a reflection of technological advancements as well as an indication of increased demand resulting from an ever-growing population.

The hemispherical bottom water tower was considered the standard of the industry from the late 1890s to about 1940. The hemispherical form had the significant advantage of reducing stresses. Further, the tank's shape made securing it to the tower easier and provided ready access for ongoing maintenance. The form was also thought to be more pleasing to the eye (*Towers and Tanks for Waterworks*, 178). Hemispherical tanks with a capacity of over 50,000-gallons (a 100,000-gallon elevated tank being considered large through ca.1910) typically had a conical roof of light, steel-plate and a projecting eave. A flagstaff was often used both as ornamentation and to provide rigidity to the roof (*Towers and Tanks for Waterworks*, 197). Ladders were recommended to run along one of the legs beginning near the ground and extending to the roof. Such ladders required steel clip connections at regular intervals (*Towers and Tanks for Waterworks*, 199). The balcony provided access to the tank but, just as importantly, acted as a support girder (often referred to as a stiffener) around the perimeter of the tank. Design guidelines recommended that plate steel with drain holes be utilized for the balcony deck rather than wood (*Towers and Tanks for Waterworks*, 256).


The task of painting the water tower required considerable effort; the proper finish reduced maintenance and assured the longevity of the structure. Beginning with a clean surface was paramount, followed by a primer and a finish coat. Red lead oxide, lampblack, and linseed oil were the primary elements of the paint primer with asphaltic varnish used as the finish coat (*Towers and Tanks for Waterworks*, 256). Most water towers of the period sported a silver tower and tank, black lettering, and a red roof.

The earliest examples of the hemispherical bottom were constructed of riveted plates, with the use of welding technology coming into play with the advent of World War II. The major companies active in water tower construction developed variations on the hemispherical form. In the mid-1920s, the Pittsburgh-Des Moines Steel Company (PDM) began using what they termed an elliptical bottom; by diminishing the elongation of the tank form, the overall height of the tower could be lessened. The structure was otherwise the same as a hemispherical tower, utilizing laced channel columns and a cone roof. At that time, unofficial company trademarks were introduced in the design of the towers' balcony stiffeners. PDM utilized a running "V" while others adopted an "X" or vertical supports. This practice provided a ready means for identifying the builder of the water tower (*Towering Over America*, 39).

The Osseo Water Tower retains all of the hallmark elements of a pre-World War II, hemispherical bottom type, including a riveted tank, conical roof, a four-post lattice tower with cross bracing and a balcony stiffener with a running "X" design, marking the tower as a construction by a company other than the Pittsburgh-Des Moines Steel Company.

Although the Minneapolis Steel and Machinery Co., the builder of the Osseo Water Tower, erected water towers across Minnesota and the Midwest, no comprehensive survey of water towers in Minnesota has been completed to fully document their contributions. It is not known how many were built in Minnesota or, of those constructed by the company, which remain and in what condition. Two other companies, the Chicago Bridge and Iron Company (now CBI, Inc.) and the Pittsburgh-Des Moines Steel Company (now PDM, Inc.), dominated the water tower construction business in the Midwest. As the typological descriptions on the pages to follow indicate, the majority of advancements in water tower engineering are attributed to one or the other of these two dominant companies.


FIGURE 13. OSSEO WATER TOWER PLANS – 1915



(SOURCE: City of Osseo, Vertical Files)

Design plans for the Osseo Water Tower supplied by Minneapolis Steel and Machinery Co.

FIGURE 14. OSSEO WATER TOWER PLANS – 1915



(SOURCE: City of Osseo, Vertical Files)

Water tower construction plans by Minneapolis Steel and Machinery Co. include this detail of the tank.

4.3 Bibliography

100 Year History of the City of Osseo: Osseo Centennial, 1875-1975. Souvenir Centennial Booklet. Osseo: Osseo Centennial Committee, 1975.

AKAY Consulting Postcard Collection. Minneapolis, MN.

Atlas of Hennepin County, Minnesota. Minneapolis, MN: Hennepin Atlas and Publishing Co., 1913.

City of Osseo. Village Council Meeting Minutes & Vertical Files. Osseo, MN.

Foster, Jim. *Towering Over America: The 100 Year History of Pitt-Des Moines, Inc.* Pitt-Des Moines, Inc., 1992.

Hazlehurst, J.N. *Towers and Tanks for Waterworks. The Theory and Practice of Their Design and Construction.* New York: John Wiley & Sons, 1907.

Hudson, Horace Bushnell. A Half Century of Minneapolis. Mpls., MN: Hudson Publishing Co., 1908.

Map of Hennepin County, Minnesota, 1873. St. Paul, MN: Geo. B. Wright & G. Jay Rice, Pub., 1873.

Mathis, Gregory R. "Steel Water Towers Associated With South Dakota Water Systems, 1894-1967: An Historic Context." Prepared for South Dakota State Historical Society. St. Paul, MN: The 106 Group, 2012.

McDowell, Alexa. "Elk River Water Tower." National Register of Historic Places Nomination. December 12, 2011.

Speng, Ronald E. "They Didn't Just Grow There – building Water Towers in the Post-War Era." *Minnesota History* [Winter 1992]: 131-141.

Ziebarth, Marilyn. "Minnesota Tower on the National Register of Historic Places." *Minnesota History* [Winter 1992]: 142-144.

Internet Sources

EBAY.com. Last accessed 02/28/2015).

Minnesota Communities Data. www.lakesnwoods.com. Last accessed 02/24/2015.

Minnesota Historical Society. National Register of Historic Places. http://nrhp.mnhs.org. Last accessed 02/28/2015.

Topographic Map. http://store.usgs.gov. Accessed 02/11/2015.

Minnesota Department of Health. "A Look at Water Towers." http://www.health.state.mn.us/ divs/eh/water/com/waterline/featurestories/watertowers.html. Accessed 02/21/2015.

Minnesota Historical Society Collections Online (Historic images). http://greatriversnetwork.org/ index.php?brand=cms&q=water+tower. Last accessed 02/27/2015.

5.0 SURVEY RESULTS AND STATEMENT OF SIGNIFICANCE

5.1 Survey of Hemispherical Water Towers

The lack of a comprehensive survey of Minnesota water towers limits our ability to make a thorough comparison between the Osseo Water Tower and other towers of the same era and/or type. However, the present survey project identified the water towers in some 168 Minnesota communities. Although the primary goal of the survey was the identification of hemispherical bottom towers (both extant and non-extant) within 50 miles of Osseo, that process also resulted in the documentation of many other towers covering a broad range of locations, types, and construction periods (a complete table of resources is included in the appendices).

Six Minnesota examples of the hemispherical bottom tank are currently listed on the National Register of Historic Places. Five of the six are located in the state's Iron Range, their significance attached, in part, to their historical association with the development of that region. The sixth is located at Elk River, 19 miles northwest of Osseo. Each of those six towers is representative of their period of construction and of the hemispherical bottom type. The following table provides an overview of the six towers along side that at Osseo.

Location	Туре	Built	Built By	Capacity
Elk River	Hemispherical Bottom: Riveted	1920	Minneapolis Steel & Machinery Co.	100,000 gal.
Trommald	Hemispherical Bottom: Riveted	1918	Minneapolis Steel & Machinery Co.	50,000 gal.
Ironton	Hemispherical Bottom: Riveted	1913	Minneapolis Steel & Machinery Co.	75,000 gal.
Cayuna	Hemispherical Bottom: Riveted	1912	Minneapolis Steel & Machinery Co.	50,000 gal.
Crosby	Hemispherical Bottom: Riveted	ca.1920	Des Moines Bridge & Iron Co.*	100,000 gal.
Deerwood	Hemispherical Bottom: Riveted	1914	Des Moines Bridge & Iron Co.	50,000 gal.

FIGURE 15. NATIONAL REGISTER LISTED, HEMISPHERICAL WATER TOWERS IN MN

* Des Moines Bridge & Iron Co. is the predecessor firm to the Pittsburgh-Des Moines Steel Company, now PDM.

The work to identify hemispherical water towers was undertaken in a variety of ways including a driving survey, Google image search for current towers, satellite maps, an Internet search for historic images, and telephone interviews with City offices. Particular emphasis was paid to incorporated communities located within 50-miles of Osseo. Generally speaking, that radius is dominated by the Minneapolis-St. Paul metropolitan area on the east and by a more rural landscape to the west.

Within the Twin Cities, a number of historic water towers of the hemispherical and flat-bottom type remain, although none but the hemispherical tower at Robbinsdale is believed to municipally owned. In Minneapolis a tank remains in place atop the Pillsbury A Mill in St.

Anthony Main and across the river on the elevators associated with what is now the Mill City Museum. A hemispherical water tower is located in Arden Hills on the site of the former Twin Cities Ordnance Plant and a flat bottom remains near Bandana Square in St. Paul. Each of these historic towers (along with others associated with commercial, industrial, and railroad interests) has merit and their history and significance bear further investigation.

It is important to state clearly that the present survey and evaluation provides only a start at identifying Minnesota's historic water towers and the role they played in the development of the communities they served as elements of municipal water systems. Although the specifics of transitions from one water type to another is not examined in this document, the overarching reason communities added another tower to their system was that their population outgrew the capacity of an existing tower. How that played out varies from community to community. In some cases, an older tower was supplemented by the addition of a new water tower. In other cases, a high capacity tower replaced an older, smaller tower; this is the dominant scenario in the Metropolitan area, which is now dominated by elevated spheroids and hydropillar type towers with capacities in excess of 1,000,000-gallons.

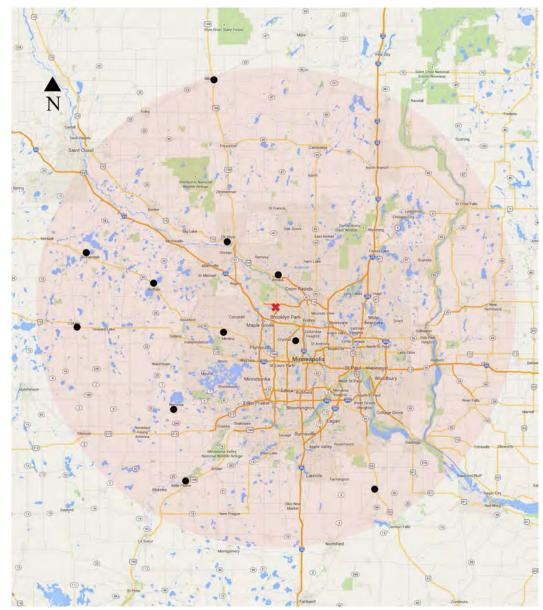
FIGURE 16. BRANDON, MINNESOTA – 2012

(SOURCE: http://1.bp.blogspot.com/-qMBuOzQgXjs/UDPImqZzorI/AAAAAAABJ8/ mY6ySKKQOIE /s1600/ Dual+Water+towers+by+Plaster.jpg. Accessed 02/27/2015)

In the case of Brandon, Minnesota the ca.1920 hemispherical tower was removed after the elevated spheroid was completed in 2012.

The present survey indicates that the Osseo Water tower stands as one of only five historic, municipal, hemispherical towers within a 50-mile radius; at one time there having been at least eleven towers of that type in a 50-mile radius (Figure 17). It should be noted that the number of non-extant, municipal towers of the hemispherical type is undoubtedly higher – more extensive research into Metropolitan resources is needed to fully appreciate the loss of historic towers of that type.

FIGURE 17. MAP OF HEMISPHERICAL WATER TOWERS WITHIN 50-MILES



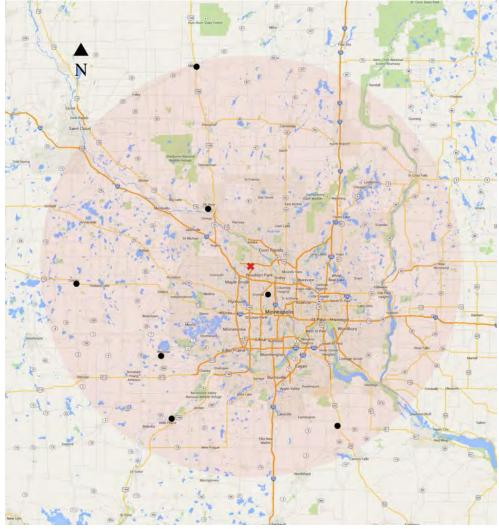
(Base Map: maps.google.com. Accessed 02/01/2015)

Known historic locations of municipal water towers of the hemispherical type are indicated.

FIGURE 18. HEMISPHERICAL WATER TOWERS WITHIN 50-MILES OF OSSEO, MN

TOWN	STATUS	
	Extant	Non-Extant
Annandale		X
Anoka		X
Belle Plaine		X
Buffalo		X
Cokato		X
Elk River	X	
Hampton	X	
Medina		X
Milaca	X	
Robbinsdale	Х	
Waconia	Х	

FIGURE 19. MAP OF EXTANT HEMISPHERICAL WATER TOWERS WITHIN 50-MILES



(Base Map: maps.google.com. Accessed 02/01/2015)

The locations of EXTANT municipal water towers of the hemispherical type are indicated.

The survey also documented a sampling of hemispherical water towers located from 50 to 100 miles from Osseo (Figure 20). Of the 22 hemispherical water towers identified in that distance range, 13 are extant and 9 are non-extant. An additional 36 water towers of the hemispherical type were identified in towns more than 100 miles from Osseo. Of those 36 towers, 19 (including the five Iron Range towers listed on the National Register) are extant and 17 are non-extant (Figure 21).

FIGURE 20. HEMISPHERICAL WATER TOWERS 50-100 MILES FROM OSSEO

TOWN	STATUS	
	Extant	Non-Extant
Bird Island	X	
Blooming Prairie	X	
Braham		X
Cold Spring		X
Dassel		X
Eden Valley	X	
Fairfax		X
Foley		X
Freeport	X	
Gaylord	X	
Good Thunder	X	
Goodhue	X	
Hamburg	X	
Hinckley		Х
Janesville		Х
Kellogg		Х
Mora		Х
Richmond	X	
Silver Lake	X	
Stewart	X	
Wanamingo	Χ	
Watkins	Χ	

FIGURE 21. COLD SPRING HEMISPHERICAL UNDER CONSTRUCTION - Undated



(SOURCE: AKAY Consulting Postcard Collection) June 23, 2015 AKAY Consulting – Minneapolis, Minnesota

FIGURE 22. HEMISPHERICAL WATER TOWERS 100-PLUS MILES FROM OSSEO

TOWN	STATUS	
	Extant	Non-Extant
Ada		X
Albert Lea		X
Alexandria		X
Baudette	X	
Brandon		X
Breckenridge		X
Buhl	X	
Canton	X	
Cayuna	X	
Chisholm		Χ
Clara City		X X
Cloquet		X
Crosby	X	
Danube	X	
Deerwood	X	
Elmore		X
Eveleth		X
Floodwood	X	
Graceville	X X X	
Harmony	X	
Ironton	X	
Jeffers	X X	
Kelliher	X	
Kerkhoven		X
Marble	X	
Milan		X
Morris		X
Murdock	X	
Osakis	X	
Starbuck		X
Trommald	X	
Verndale	X	
Vernon Center	X	
Wabasso		X
Warroad		X
Wheaton		X

FIGURE 23. KERKHOVEN HEMISPHERICAL – Undated



(SOURCE: MNHS Online Collection. Accessed 03/01/2015).

5.2 Statement of Significance

The Osseo Water Tower, located in the corporate limits of Osseo in Hennepin County, Minnesota, is an all-steel water tower constructed in 1915 to store water and to maintain water pressure in the city water system. The development of the water system was undertaken for the purpose of providing piped water to the homes and businesses of a growing community and had the added (and significant) benefit of providing adequate fire protection. The water tower is a typical example of the property type of that era, featuring a suspended, hemispherical tank on a four-post, lattice-girder trestle tower. The water tower retains a high level of historic integrity and remains a prominent visual feature on the community's landscape.

The Osseo Water Tower is eligible for listing on the National Register of Historic Places under Criterion A. The tower is considered locally significant in its association with the history of community planning and development in Osseo, specifically as it relates to the development of municipal services to support a growing community.

The development of a water works system is a common element of historic municipal planning. As a result, water towers have been historically and remain today highly visible structures on the Minnesota landscape. Water towers come in a variety of shapes and sizes, the form and scale in a specific community indicative of its era of construction and population of the town. From the 1890s through about 1940, the hemispherical bottom type of water tower was commonly utilized in young communities making them commonplace, but no less indicative of the community in which they were located.

With storage capacities ranging from 50,000-100,000 gallons, the utility of a hemispherical bottom water tower was limited to smaller communities. As a result, they have become obsolete in many cases, particularly in large metropolitan areas like the Twin Cities where towers with storage capacities exceeding 1,000,000-gallons are quickly replacing smaller towers.

Further, the Osseo Water Tower is eligible for listing on the National Register of Historic Places under Criterion C. The water tower is considered locally significant as an example of engineering practices applied to a structure that embodies the distinctive characteristics of a property type of a specific period: the Osseo Water Tower represents a specific type of water tower, the hemispherical bottom, that exemplifies the evolution of water supply systems during the period from the 1890s to about 1940. The elevated steel water tank was developed in the 1890s and by the early twentieth century was the typical type utilized in communities across the state and nation. Once a common landmark on the Minnesota landscape, this particular form of the water tower is quickly vanishing as the requirements of communities grow beyond the capacity of the early tower and are thus replaced by larger capacity structures. The Osseo Water Tower is an excellent representative of the type that featured distinctive characteristics including all steel materials, a conical roof, a riveted tank with a suspended, hemispherical bottom, and a tower of four lattice-channel posts with diagonal tie rods. The retention of a high degree of historic integrity marks the Osseo Water Tower as well-preserved example of a representative and vanishing form.

6.0 RECOMMENDATIONS

The work of the intensive level survey and evaluation provides solid evidence that the Osseo Water Tower is eligible for listing on the National Register of Historic Places and it is the primary recommendation of this report that the City of Osseo undertake the nomination process.

To complete a successful nomination, additional research must be undertaken to more thoroughly support the case for significance under Criterion A. That work should include locating an archive of newspaper holdings of the period (neither the City nor the Osseo Public Library retain those documents) for the purpose of providing a clearer picture of the forces at play in the development of the water-works system. Specifically, were other issues such as pressures from insurance companies that compelled the City to address establish a water-works?

The Osseo water tower is no longer in use and expenditures to maintain it have not been budgeted. The City estimates they will need to invest approximately \$200,000 to properly maintain the structure and, without financial support, they do not see that funds can be earmarked for that purpose. It is the hope that National Register listing will open avenues of funding that will allow them to undertake an historic rehabilitation of the water tower.

Given the diminishing number of historic water towers in Minnesota and in the metropolitan area in particular, a statewide survey of towers is recommended. Such a project would provide a more comprehensive understanding of the history of public works (specifically water-works systems), document extant resources, and characterize non-extant resources – that information will be important in the case that additional "representative" forms of historic water towers seek National Register listing.

Because the water tower is ubiquitous on the Minnesota landscape, it is a resource that is largely taken for granted. If adapted to a more concise format, the future of the state's towers would certainly benefit from dissemination of the information included in this report. A small handout made available at the City Hall or public library could help accomplish that. It could also be included on the well-established "Save the Osseo Water Tower" Facebook page. The completion of a statewide survey of historic water towers, if undertaken, should include a well-developed public education component.

The Osseo Heritage Preservation Committee is a small but dedicated group. They have actively engaged the community and City on this particular project, utilizing a variety of approaches to do so. Like all small groups, however, additional support from State resources would be of great use.

APPENDICES

- 1. Research Design
- 2. Site Form
- She Form
 Typologies
 Table of Minnesota Water Towers Surveyed
 Project Press

RESEARCH DESIGN

RESEARCH DESIGN

Intensive Level Survey and Evaluation of the Osseo Water Tower

Objectives

The purpose of the intensive level survey and evaluation of the 1915 Osseo Water Tower is to determine if the structure is eligible for listing in the National Register of Historic Places. The survey will evaluate the tower itself, with no associated buildings or structures extant. A map of the tower site follows.

In 2012 this firm successfully nominated the Elk River Water Tower (1922) to the National Register; the work of that process will form the outline for evaluation of the Osseo tower. Like the Elk River water tower, that at Osseo is an example of a hemispherical bottom constructed by the Minneapolis Steel & Machinery Co., although the Osseo Tower pre-dates that at Elk River by 7 years. The Elk River water tower is locally significant under Criterion A in association with the history of community growth and development in the village of Elk River. The tower is also locally significant under Criterion C as an example of a representative form of water tower that, although prevalent from the late 1890s-ca.1940, is quickly disappearing as community populations outgrow the limited holding capacity of the early tanks.

The intensive level survey of the Osseo water tower will investigate the case for eligibility under Criterion A in the structure's association with the history of Osseo's growth and development. As a catalyst for growth, it is typical that the establishment of public utilities had a significant impact on a community's ability to grow and prosper. Understanding the factors at play in establishing a water-works system, the process undertaken, and the resulting impact will provide an important understanding of the water tower's place in the town's history.

The survey will also investigate the case for eligibility under Criterion C as an example of a representative property type – the hemispherical bottom. As a structure that was once commonplace in Minnesota, it will be important to establish how rare the form is today.

Methods

To investigate the case for National Register eligibility under Criterion A the primary research will focus on the history of the development of the Osseo water-works system, of which the tower was the key component. City records and newspaper accounts will be the primary sources for that information. Contextual support will be provided by a variety of resources including National Register nominations, South Dakota's statewide survey of water towers, and various relevant historical texts.

In the work of investigating eligibility under Criterion C, the survey will utilize the historical context and typologies developed in the Elk River tower nomination. Most important to the case for eligibility under Criterion C, the current survey and evaluation will involve a systematic identification and analysis of municipal water towers of the

same form within a specified radius – the previous National Register nominations of Minnesota water towers (including the Elk River tower) having done little to address the question of how many hemispherical water towers once existed in Minnesota and how many of those remain.

To that end, a survey area of 50-miles surrounding Osseo will be investigated – the goal will be to identify municipally owned, hemispherical water towers, extant and non-extant. The identification process will be undertaken using multiple methods.

- 1. Driving survey. A driving survey will be conducted of the portion of the survey area lying within metropolitan area and of the primary roadways (e.g. MN-10) of the non-metro area within the 50-mile radius.
- 2. Online search of historic images. Multiple sources (both scholarly and nonscholarly) have image collections online. An online search for historic images of hemispherical towers will provide one source for identifying towns that historically utilized hemispherical towers. Follow-up will then be undertaken to determine which of the historic towers are extant.
- 3. GoogleEarth search. An online aerial search for towers in towns located within the survey area will be used to confirm the presence of or lack of an historic water tower.
- 4. City contact. Phone calls to city offices will be made to confirm the findings of the previous methods particularly in the case when historic images document a hemispherical tower.

All findings will be recorded in a table, with those directly relevant to the case for significance at Osseo incorporated into the report text.

Expected Results

It is anticipated that the Osseo Water Tower will be found eligible for listing in the National Register of Historic Places under Criterion A and Criterion C. As an integral part of a water-works system, a community's water tower was an important element in a town's effort to grow, both in size and population. In that role, the water tower is an important piece in the record of that shift in a town's history. As a result, a case for significance under Criterion A is likely.

Because water towers were commonplace, the important piece for making a case for listing will be to establish the Osseo Water Tower as an example of a rare (or increasingly rare) representative type. Lacking a statewide survey of historical water towers, we are not able to readily place the Osseo tower within an established context. However, casual observation suggests that the population growth experienced by Minnesota towns, specifically those within or adjacent to the Minneapolis-St. Paul metropolitan area, is resulting in the replacement of small capacity towers (i.e. historical towers) by those with capacities able to serve a larger population. As a result, it is anticipated that a case can be made that the 1915 Osseo water tower is indeed one of a vanishing property type.

Only a statewide survey of historic water towers (of all types) will provide a comprehensive context for evaluating these structures, however, the present survey will establish an initial database of known hemispherical water towers within the prescribed area. It's expected that during the course of identifying hemispherical towers within 50-miles of Osseo numerous other historical towers will also be identified – those resources will also be recorded in an attempt to support the historic record of Minnesota water towers.

Aerial Site View - 2015



(SOURCE: www.maps.google.com. Accessed 02/25/2015).

The location of the 1915 Osseo water tower is indicated.

SITE FORM

Site Inventory Form	Relationsh	rict with known b nip: Contribu o a potential dis er Status:(any th eview & Complia	ooundaries (ent ting D Nonc trict with yet un at apply) D Lis	ontributing known bound sted De-lis	10.)
1. Name of Property					
historic name Osseo Water Tow	er				
other names/site number					
2. Location					
street & number 415 Central Ave	enue (aka 25 4 th St	reet NW)			
city or town Osseo				ounty Hennep	
Legal Description: (If Rural) Town	ship Name	Township	1 (1 (1 (1 (1 (1 (1 (1 (1 (1 (1 (1 (1 (1		Quarter of Quart
(If Urban) Subdivision Origin	alTown	119 Block	(s) 11	13	Lot(s)
3. State/Federal Agency Certif			<u>1~1</u>		
4. National Park Service Certif					
5. Classification	reaction found and				
Category of Property (Check only building(s) district site structure object	If Non-Elig Enter nun	gible Property	If Eligible Contribut	Property, ent	ter number of: ontributing buildings sites structures objects Total
Name of related project report or n Title McDowell, "Intensive Level Surve 6. Function or Use			he property is not F	part of a multiple Historical Architec	property examination). tural Data Base Number
Historic Functions (Enter categorie	es from instructions)	Curr	ent Functions	(Enter categories	from instructions)
WATER TOWER/Municipal			IN USE		
			_		
7. Description					
Architectural Classification (En	ter categories from inst	ructions) Mate	rials (Enter categ	pories from instruc	ctions)
HEMISPHERICAL BOTTOM		found	lation		
		walls	(visible materia	al)	
		roof			
		other		STEEL	
Narrative Description (X SE	E CONTINUATION			the first of the first second se)
8. Statement of Significance					
Applicable National Register Crite ☑ Yes □ No □ More Research □ Yes ☑ No □ More Research ☑ Yes □ No □ More Research ☑ Yes □ No □ More Research □ Yes ☑ No □ More Research □ Yes ☑ No □ More Research	Recommended Recommended Recommended	A Property B Property C Property	is associated wit is associated wit has distinctive a	th significant even th the lives of sign rchitectural cha	ents. gnificant persons.

County City	Hennepin Osseo	Address 415 Centra	al Avenu	ie (aka 25 4 th St	reet NW)	Site Number HE-OSC-067 District Number
Criteri	a Consideration	s				
		ious institution or used	ΠE	A reconstructed	building, object	ct. or structure.
L .a	for religious purpo			A commemorativ		
ПВ	Removed from its		G	Less than 50 year	ars of age or a	chieved significance within the past
	A birthplace or gr			50 years.	1.1.1.2.1.1.1.	
	A cemetery					
	Adda to a start and			and the second second	Service .	
Areas	of Significance	(Enter categories from instruc	ctions)	Significant		
				Construction d	Contraction of the second s	and a second second second
COMM	IUNITY GROWT	H & DEVELOPMENT		1915 Other dates in		rca or estimated date
ENGIN	EERING			Other dates, in	cluding renovati	1011
ENGIN	LEKING					
Signifi	icant Person			Architect/B	luilder	
		r Criterion B is marked above)	Architect		
1	10 10 10 10 10 10 1 10 10					
				Builder		
_					s Steel and N	
Narrat	tive Statement	of Significance (X S	SEE CO	NTINUATION S	HEETS, WH	ICH MUST BE COMPLETED)
	or Bibliographic		1.1.1			
		inuation sheet for citations of	the books	articles, and other	sources used in	preparing this form
	ographic Data		****		41-11-1-1-1-1-1-1-1-1-1-1-1-1-1-1-1-1-1	
	ferences (OPTIONA	()				
Zone		Northing		Zone	Easting	Northing
1	Lacing			2		11000
3				4		
organiz	title Alexa McDov zation AKAY Cor & number 103 W					date 03/01/2015 telephone 515-491-5432
	town Minneapoli				state MN	zip code 55401
						210 0000 00101
		ENTATION (Submit the fo	bliowing	tems with the com	pleted form)	
1. Ma 2. Sit 3. Ph cur	e plan: showing po otographs: representator of the negative eds to be provided	operty's location in a town/ osition of buildings and stru- sentative black and white p	uctures o ohotos, catalog s ventory s	in the site in relation of the photos are taken to be sheet needs to be	aken as part o included with	ad(s). f a survey for which the Society is to t the negatives/slides and the following e Taken
		Roll/slide sheet #		me/slot #		e Taken
		Roll/slide sheet #		me/slot #		e Taken
		sheet or attached photo & :			- · · · · · · · · · · · · · · · · · · ·	
		s without negatives are als				
		OF PROPERTIES, INC				
						ributing or noncontributing status)
	rn:			an er sennsner far		
a.	A sketch of the fr	ame/truss configuration in	the form	of drawing a typic	cal middle ben	t of the barn.
b.	A photograph of	the loft showing the frame	configur	ation along one si	de.	
C.		an of the interior space arra				dimensions in feet.
State	Historic Preserv	ation Office (SHPO) U	se Only	Below This Li	ne	Contraction of the second seco
		vey opinion on National				More Research Recommended
		esignated property or pa				Annald Classic Statistics (Statistics)
Comm	ents:					

Evaluated by (name/title):

Date:

Related District Number

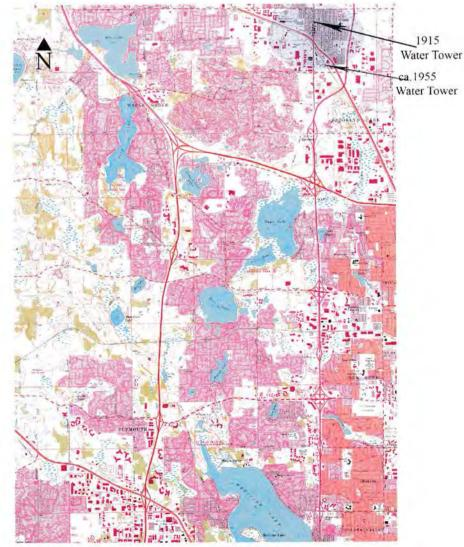
Osseo Water Tower	Hennepin
Name of Property	County
415 Central Avenue (aka 25 4 th Street NW)	Osseo
Address	City

7. Property Description

Page 1

The community of Osseo, Minnesota is located in northwestern Hennepin County, near the northwest edge of the Minneapolis metropolitan area (Figure 1). The city is situated between the cities of Brooklyn Park on the east and Maple Grove on the west, carrying an historic association with each. The original town of Osseo (including the site of the water tower) is currently wedged between Highway 169, which runs north to south from Minneapolis on the south, and MN-81, which runs diagonally on the west edge of town. The route of the historic Jefferson Highway runs north to south along Central Avenue, bisecting the community.

FIGURE 1. USGS 7.5 Minute Topographic Map - Osseo Quad - 1980



(SOURCE: http://store.usgs.gov/. Accessed 01/15/2015.)

The locations of Osseo's two water towers are indicated.

Related District Number

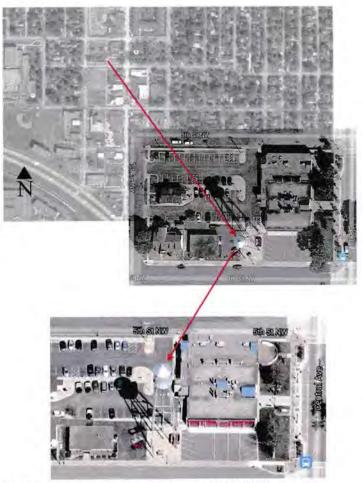
Page 2

Osseo Water Tower	Hennepin
Name of Property	County
415 Central Avenue (aka 25 4th Street NW)	Osseo
Address	City

The 1915 Osseo Water Tower is sited on a .75-acre parcel of city property in the northwest corner of the intersection of Central Avenue and 4th Street NW. The parcel is located on the west side of Central Avenue (Jefferson Highway), across Central Avenue from Boerboom Veterans Park. A 1967 building housing City Hall, the public library, and the fire department is located immediately to the east (Figure 2). A mid-twentieth century, one-story commercial building is situated on the west.

The water tower site is fully paved, the tower pad adjoining parking areas associated with the City property and with the commercial building on the west. With the exception of a small lawn north of the commercial building and the planted parking strip in front (east) of the City Hall, the entire block upon which the Osseo Water Tower is sited has been paved. The tower has an approximate 30-foot setback from 4th Street NW on the south.

FIGURE 2. Aerial Site View - 2015



(SOURCE: www.maps.google.com. Accessed 02/25/2015).

The location of the 1915 Osseo water tower is indicated.

Related District Number

Page 3

Osseo Water Tower	Hennepin
Name of Property	County
415 Central Avenue (aka 25 4 th Street NW)	Osseo
Address	City

The Osseo Water Tower is situated at the north end of the city's historic downtown commercial area, which stretches along the historic route of the Jefferson Highway, three and a half blocks south from the water tower to MN-81. A cross-section of commercial, governmental and residential properties are located in the immediate vicinity of the tower site (Figure 3-4). By-in-large, these properties post-date the water tower, with a number dating to the recent past – this is particularly true north of the tower property where large-scale residential development is underway.

The 1915 Osseo Water Tower features a cylindrical, riveted-steel tank with a suspended, hemispherical bottom. A riveted, conical roof with a finial caps the tank, which is encircled by a girder balcony stiffener (Figure 7). The 50,000-gallon tank is elevated on a four-post, lattice-girder trestle tower that rises to 127-feet, 4-inches. Diagonal tie rods provide additional stability to the tower. The tower's four posts are riveted to a poured-concrete pad. An 8-inch standpipe connects the tank with the underground water system; it is bolted at the base to the concrete pad. A steel plaque reading "1915 Minneapolis Steel and Machinery Co Builders Minneapolis Minn." is riveted to the tower's northeast leg. A caged access ladder rises on the same leg of the tower from a point just above the plaque to the roof peak.

The Osseo Water Tower is currently painted silver with the city name appearing in black, block lettering (Figure 8). Typically, hemispherical water towers of a similar construction period were painted silver (both tower and tank) with a red roof and black lettering. Because it is in black and white, an historic image of the Osseo Water Tower neither confirms nor refutes that as the historical scheme.

FIGURE 3. Photograph - Site View - 2015



(SOURCE: AKAY Consulting, January 21, 2015)

View of the water tower site, looking east along 4th Street NW from near 2nd Avenue NW.

Related District Number

Page 4

Osseo Water Tower	Hennepin
Name of Property	County
415 Central Avenue (aka 25 4 th Street NW)	Osseo
Address	City

FIGURE 4. PHOTOGRAPH - SITE VIEW - 2015



(SOURCE: AKAY Consulting, January 21, 2015)

View of the water tower site, looking west along 4th Street NW from near 1st Avenue NE.

Related District Number

Page 5

Osseo Water Tower	Hennepin
Name of Property	County
415 Central Avenue (aka 25 4th Street NW)	Osseo
Address	City

FIGURE 5. PHOTOGRAPH - 2014



(SOURCE: AKAY Consulting - May 28, 2014)

View of the 1915 Osseo water tower, looking northwest from near the intersection of Central Avenue and 4th Street NW. Although now housed in a 1967 building, the Fire Department and City Hall (seen here) remain physically associated with the historic water tower.

FIGURE 6. HISTORIC IMAGE - Undated



(SOURCE: 100 Year History of the City of Osseo, 69.)

In this view of the historic City Hall/Fire Department looking southwest from Central Avenue, the legs of the 1915 Osseo Water Tower are in view behind the building.

Related District Number

Page 6	
Osseo Water Tower	
Name of Droparty	

Hennepin	
County	
Osseo	
City	
	County Osseo

FIGURE 7. PHOTOGRAPH – 2014



(SOURCE: AKAY Consulting - May 28, 2014)


The Osseo Water Tower is a riveted-steel, hemispherical tank on four lattice legs. The tower, constructed by the Minneapolis Steel and Machinery Co. in 1915, rises to a height Of just over 127-feet with a 50,000-gallon holding capacity.

Related District Number

Page 7

Osseo Water Tower	Hennepin
Name of Property	County
415 Central Avenue (aka 25 4 th Street NW)	Osseo
Address	City

FIGURE 8. PHOTOGRAPH - 2014



(SOURCE: AKAY Consulting - May 28, 2014)

In this view, the riveted plates of the tank are visible. The "X" design of the balcony stiffener differentiated towers constructed by Minneapolis Steel from those of its competitors.

FIGURE 9. PHOTOGRAPH - 2014



(SOURCE: AKAY Consulting - May 28, 2014)

This plaque, bolted to the tower's northeast leg, documents construction. The plaque reads, "1915 Minneapolis Steel and Machinery Co Builders Minneapolis Minn."

Related District Number

Page 8

Osseo Water Tower	Hennepin
Name of Property	County
415 Central Avenue (aka 25 4 th Street NW)	Osseo
Address	City

8. Statement of Significance

The Osseo Water Tower, located in the corporate limits of Osseo in Hennepin County, Minnesota, is an all-steel water tower constructed in 1915 to store water and to maintain water pressure in the city water system. The development of the water system was undertaken for the purpose of providing piped water to the homes and businesses of a growing community and had the added (and significant) benefit of providing adequate fire protection. The water tower is a typical example of the property type of that era, featuring a suspended, hemispherical tank on a four-post, lattice-girder trestle tower. The water tower retains a high level of historic integrity and remains a prominent visual feature on the community's landscape.

The Osseo Water Tower is eligible for listing on the National Register of Historic Places under Criterion A. The tower is considered locally significant in its association with the history of community planning and development in Osseo, specifically as it relates to the development of municipal services to support a growing community.

The development of a water works system is a common element of historic municipal planning. As a result, water towers have been historically and remain today highly visible structures on the Minnesota landscape. Water towers come in a variety of shapes and sizes, the form and scale in a specific community indicative of its era of construction and population of the town. From the 1890s through about 1940, the hemispherical bottom type of water tower was commonly utilized in young communities making them commonplace, but no less indicative of the community in which they were located.

With storage capacities ranging from 50,000-100,000 gallons, the utility of a hemispherical bottom water tower was limited to smaller communities. As a result, they have become obsolete in many cases, particularly in large metropolitan areas like the Twin Cities where towers with storage capacities exceeding 1,000,000-gallons are quickly replacing smaller towers.

Further, the Osseo Water Tower is eligible for listing on the National Register of Historic Places under Criterion C. The water tower is considered locally significant as an example of engineering practices applied to a structure that embodies the distinctive characteristics of a property type of a specific period: the Osseo Water Tower represents a specific type of water tower, the hemispherical bottom, that exemplifies the evolution of water supply systems during the period from the 1890s to about 1940. The elevated steel water tank was developed in the 1890s and by the early twentieth century was the typical type utilized in communities across the state and nation. Once a common landmark on the Minnesota landscape, this particular form of the water tower is quickly vanishing as the requirements of communities grow beyond the capacity of the early tower and are thus replaced by larger capacity structures. The Osseo Water Tower is an excellent representative of the type that featured distinctive characteristics including all steel materials, a conical roof, a riveted tank with a suspended, hemispherical bottom, and a tower of four lattice-channel posts with diagonal tie rods. The retention of a high degree of historic integrity marks the Osseo Water Tower as well-preserved example of a representative and vanishing form.

Historical Background: Osseo and its Hemispherical Water Tower

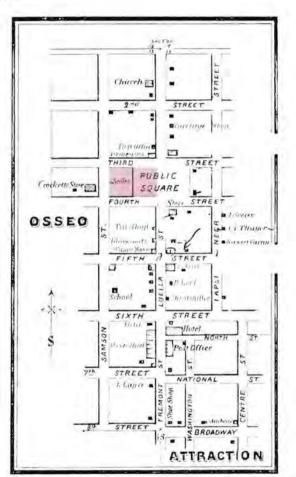
In July of 1852, Pierre Bottineau and his companions arrived on the prairie in the vicinity of what became Osseo exclaiming, "This is Paradise." Within a short period, others settled on "Bottineau Prairie" and soon established the necessities for survival and subsequent growth. Warren Sampson opened a general store and post office in 1854. In 1856 the settlement, first known as Palestine, was renamed Osseo and platted. Local histories suggest that Osseo is a Native American name, "Waseia," meaning "there is light" or, more commonly, "son of the evening star." Further speculation about the source of the city's name connects it to poet Henry Wadsworth Longfellow who mentions Osseo in the well-known poem of Indian legends, "The Song of Hiawatha" (*100 Year History*, 6).

Related District Number

Page 9

Osseo Water Tower	Hennepin
Name of Property	County
415 Central Avenue (aka 25 4 th Street NW)	Osseo
Address	City

FIGURE 10. HISTORIC PLAT - 1873



(SOURCE: Map of Hennepin County, Minnesota, 1873)

Osseo, which was platted in 1856, was laid out in a linear fashion with a public square as a central feature. Subsequent to this map, the public square was reconfigured, with a park remaining on the west half of the block on the east side of Luella Street (now Central Avenue). The highlighted block marks the location where the City Hall and water tower were constructed.

Originally governed by the townships of Brooklyn and Maple Grove, on February 24, 1875 Osseo was incorporated as a Village by an act of the state legislature (*100 Year History*, 6). The Common Council was then established with a composition of a president, three councilmen, a recorder and a treasurer. The first Council was sworn in on March 19, 1875 (Village Council Minutes, 62).

The fledgling community continued to grow with French, Canadians, Germans, and Native Americans settling there. With an increased population came the establishment of additional businesses and services. Many in the area relied on the success of potato farming, which impacted both the rural and city community. Histories indicate that as many as 100 carloads of

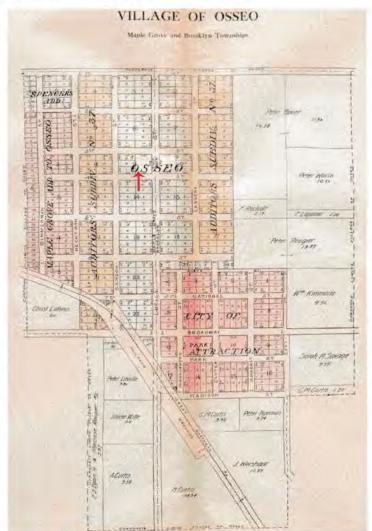
Related District Number

ugo io	Page	10	
--------	------	----	--

Osseo Water Tower	Hennepin
Name of Property	County
415 Central Avenue (aka 25 4 th Street NW)	Osseo
Address	City

potatoes were shipped by rail to the metropolitan area. A starch factory was constructed in town, which benefited area farmers, particularly in seasons when abundant crops lowered market prices in Minneapolis. At those times, the factory processed an average of 10,000 pounds of crude starch daily and employed 20 men. The encroachment of the metropolitan area eventually pushed potato farmers out of the Osseo area (*100 Year History*, 19).

FIGURE 11. HISTORIC PLAT - 1913



(SOURCE: Map of Hennepin County, Minnesota, 1873)

By 1913 Osseo had extended its boundaries to the east and to the south. The public square had been reconfigured, with Luella Street (which became Wilson Street in 1918 and is now Central Avenue) cut through its center. The arrow indicates the site upon which the water tower was constructed just two years later.

Related District Number

Page 11	Pa	ae	11	
---------	----	----	----	--

Osseo Water Tower	Hennepin
Name of Property	County
415 Central Avenue (aka 25 4th Street NW)	Osseo
Address	City

Beginning in 1914 the Osseo Village Council began to explore the costs associated with establishing electric and water service. Their intent to construct those systems resulted in a petition recorded in the minutes. The petition requested that a plan to bond in the amount of \$9,000 for an electric plant and \$11,000 for a water system be presented to the voters. A special election was set for January 12, 1915. No report appears in the minutes about the outcome of the special election (Village Council Minutes, 342).

On March 29, 1915, talk of plans to undertake the establishment of a water system in the City reappeared in the minutes of the Village Council meetings. At the March 29 meeting, Mayor Hechtman appointed a committee to arrange for "the issue and sale of the electric light and waterworks bonds" (Village Council Minutes, 351). Ordinance No. 56 (the first reading of which was undertaken at that same meeting) outlined the specifics of the plan for electrification – the bond would contract with the Minneapolis General Electric Co. for the erection and maintenance of "light poles, wires, and other fixtures in the streets, alleys, and public grounds in the Village of Osseo, MN" (Village Council Minutes, 351).

Bids for the Osseo water system were received at the May 04, 1915 council meeting. Companies that submitted proposals included the Des Moines Bridge & Iron Works (\$13,400-, not including a well), IIstrup & Olson (\$13,750-, not including the well), C.F. Bosworth (\$14,597.39, not including a well), W.D. Lowell (\$12,983.50, not including a well), Wm. C. Foster (\$13,555-, not including a well), Pastoret Construction Co. (\$13,2488-, not including a well), Chicago Bridge & Iron Works (\$3,635-, tank only), Hill-Mauring-Whalen Co. (\$14,000-, not including a well). Other companies bid for construction of the well. Those included J.F. McCarthy, Iverson (?) Artesian Well Co., and F.J. Kapp, each pricing their services by the linear foot. The Council awarded contracts to the low bids – W.D. Lowell being awarded the tower contract and J.F. McCarthy the well contract (Village Council Minutes, 360).

Specifics of the contract required that the contractor install a Smith-Vaile pump (manufactured by the Platt Iron Works, Co. of Dayton), a Fairbanks-Morse Co. motor, Eddy valves and hydrants, and that the contractor furnish a tower and tank built by the Minneapolis Steel and Machinery Company (Village Council Minutes, 360-1).

Completion of both the electrical plant and water system being contingent upon a successful bonding process. Osseo residents took to the polls on May 17, 1915. The formal resolution specific to the water system read:

"Resolved; by the Common Council of the said Village of Osseo, that said village establish, build, construct, and equip a public water works plant for the supply of water for public and private use in said village, and that said village borrow the sum of Fourteen Thousand Dollars (\$14,000.00) for the erection and construction of said water works plant and that for said purpose the said Village of Osseo issue it negotiable bonds in the sum of Fourteen Thousand (\$14,000) Dollars, Be it."

Results of the special election were positive. With more than 5/8s of duly qualified electors casting their ballot, the measure passed 83 to 22 (Village Council Minutes, 364-366).

Village Council minutes in the coming months record the process of paying off the bond debt, which was held by German American Bank in Minneapolis. With 28, \$500.00 bonds issued with a 6% per annum rate of interest, the City paid a total debt of \$14,670 with bi-annual payments beginning July 01, 1918 (Village Council Minutes, 378-379).

Beginning in April of 1916 city residents paid \$6.00 per year for water service.

Related District Number

Page 12

Osseo Water Tower	Hennepin
Name of Property	County
415 Central Avenue (aka 25 4 th Street NW)	Osseo
Address	City

FIGURE 12. HISTORIC IMAGE - ca.1916



(SOURCE: AKAY Consulting Postcard Collection)

View of the newly constructed Osseo water tower, looking northwest across Central Avenue.

Fire protection was an important benefit of the newly constructed water works. For many years, fire fighting in Osseo relied solely on a "bucket brigade." By 1900 residents were calling for more effect means of protecting the city from the threat of fire. In response, hand pumps were installed at critical locations. Such pumps required six men, three on each side of the pump, to create a strong stream of water. As small as the city remained at that time, a 300-foot hose reached most buildings (*100 Year History*, 72). The 1913 addition of a "No. 8, 40 gallon Chemical Engine with 50-foot of hose" at a cost to the City of \$222.50 was a decided advancement in the city's fire protection capability (Village Council Minutes, 294).

Related District Number

Page 13

Osseo Water Tower	Hennepin
Name of Property	County
415 Central Avenue (aka 25 4 th Street NW)	Osseo
Address	City

Shortly after the construction of the water works system, Council minutes record the activities related to fire protection. In September of 1915 the Council received communication from the "Department of Insurance relative to the 2% of fire insurance premiums payable to the Village each year, provided a regular fire organization was maintained" (Village Council Minutes, 389). It was the Commercial Club that called a meeting with the State Department of Insurance, resulting in the formal creation of the Osseo Fire Department. Chartered on December 10, 1915, the department had a crew of 36 men led by Chief George Heesen and Assistant Chief, George Neumann (*100 Year History*, 73). The Council supported the newly formed department, with multiple entries reflecting presentations by the Osseo Fire Department requesting equipment, etc. noted over the coming months. In February of 1916, the Council moved to purchase 500-feet of "Helmet" hose from the Eureka Fire Hose Manufacturing Co. at a cost of \$,80/foot.

Osseo's first fire truck was purchased in 1929. Where once the ringing of church bells sounded a fire alarm, the construction of the water tower eventually resulted in the location of a siren at that site (100 Year History, 73).

The Hemispherical Bottom Type

The concept of storing water at a raised elevation for the purpose of creating sufficient pressure to distribute it to a population has existed in various forms since antiquity. With the advancements of the Industrial Age and the requirements that came with the development of the railway system in America, the concept of water distribution that began with the aqueducts of Rome was transformed into the design of elevated water tanks (a.k.a., water towers). The earliest examples of water towers appeared in the U.S. in the 1880s to supply the boilers of steam engines and, when towns and cities grew up along a railroad line, water tower engineering was refined to provide fire protection and to pipe water to the growing communities. Water tower forms and scale changed through time, a reflection of technological advancements as well as an indication of increased demand resulting from an ever-growing population.

The hemispherical bottom water tower was considered the standard of the industry from the late 1890s to about 1940. The hemispherical form had the significant advantage of reducing stresses. Further, the tank's shape made securing it to the tower easier and provided ready access for ongoing maintenance. The form was also thought to be more pleasing to the eye (*Towers and Tanks for Waterworks*, 178). Hemispherical tanks with a capacity of over 50,000-gallons (a 100,000-gallon elevated tank being considered large through ca.1910) typically had a conical roof of light, steel-plate and a projecting eave. A flagstaff was often used both as ornamentation and to provide rigidity to the roof (*Towers and Tanks for Waterworks*, 197). Ladders were recommended to run along one of the legs beginning near the ground and extending to the roof. Such ladders required steel clip connections at regular intervals (*Towers and Tanks for Waterworks*, 199). The balcony provided access to the tank but, just as importantly, acted as a support girder (often referred to as a stiffener) around the perimeter of the tank. Design guidelines recommended that plate steel with drain holes be utilized for the balcony deck rather than wood (*Towers and Tanks for Waterworks*, 256).

The task of painting the water tower required considerable effort; the proper finish reduced maintenance and assured the longevity of the structure. Beginning with a clean surface was paramount, followed by a primer and a finish coat. Red lead oxide, lampblack, and linseed oil were the primary elements of the paint primer with asphaltic varnish used as the finish coat (*Towers and Tanks for Waterworks*, 256). Most water towers of the period sported a silver tower and tank, black lettering, and a red roof.

The earliest examples of the hemispherical bottom were constructed of riveted plates, with the use of welding technology coming into play with the advent of World War II. The major companies active in water tower construction developed variations on the hemispherical form. In the mid-1920s, the Pittsburgh-Des Moines Steel Company (PDM) began using what they termed an elliptical bottom; by diminishing the elongation of the tank form, the overall height of the tower could be lessened. The structure was otherwise the same as a hemispherical tower, utilizing laced channel columns and a cone roof. At that time, unofficial company trademarks were introduced in the design of the towers' balcony stiffeners. PDM utilized a

Related District Number

Page 14

Osseo Water Tower	Hennepin
Name of Property	County
415 Central Avenue (aka 25 4th Street NW)	Osseo
Address	City

running "V" while others adopted an "X" or vertical supports. This practice provided a ready means for identifying the builder of the water tower (*Towering Over America*, 39).

The Osseo Water Tower retains all of the hallmark elements of a pre-World War II, hemispherical bottom type, including a riveted tank, conical roof, a four-post lattice tower with cross bracing and a balcony stiffener with a running "X" design, marking the tower as a construction by a company other than the Pittsburgh-Des Moines Steel Company.

Although the Minneapolis Steel and Machinery Co., the builder of the Osseo Water Tower, erected water towers across Minnesota and the Midwest, no comprehensive survey of water towers in Minnesota has been completed to fully document their contributions. It is not known how many were built in Minnesota or, of those constructed by the company, which remain and in what condition. Two other companies, the Chicago Bridge and Iron Company (now CBI, Inc.) and the Pittsburgh-Des Moines Steel Company (now PDM, Inc.), dominated the water tower construction business in the Midwest. As the typological descriptions on the pages to follow indicate, the majority of advancements in water tower engineering are attributed to one or the other of these two dominant companies.

FIGURE 13. OSSEO WATER TOWER PLANS - 1915



(SOURCE: City of Osseo, Vertical Files)

Design plans for the Osseo Water Tower supplied by Minneapolis Steel and Machinery Co.

Related District Number

Page 15

Osseo Water Tower	Hennepin
Name of Property	County
415 Central Avenue (aka 25 4 th Street NW)	Osseo
Address	City

FIGURE 14. OSSEO WATER TOWER PLANS - 1915



(SOURCE: City of Osseo, Vertical Files)

Water tower construction plans by Minneapolis Steel and Machinery Co. include this detail of the tank.

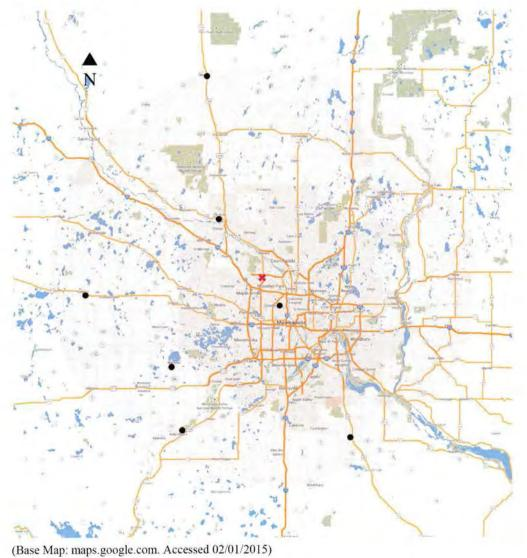
The Osseo Water tower stands as one of only five historic, municipal, hemispherical towers within a 50-mile radius; at one time there having been at least eleven towers of that type in a 50-mile radius (Figure 15). The city's represented are: Elk River, Hampton, Milaca, Robbinsdale, and Wacona. It should be noted that the number of non-extant, municipal towers of the hemispherical type is undoubtedly higher – more extensive research into Metropolitan resources is needed to fully appreciate the loss of historic towers of that type.

Related District Number

Page 16

Osseo Water Tower	Hennepin
Name of Property	County
415 Central Avenue (aka 25 4 th Street NW)	Osseo
Address	City

FIGURE 15. MAP OF EXTANT MUNICIPAL HEMISPHERICAL WATER TOWERS WITHIN 50-MILES



The locations of EXTANT municipal water towers of the hemispherical type are indicated.

Related District Number

Page 17

Osseo Water Tower	Hennepin
Name of Property	County
415 Central Avenue (aka 25 4th Street NW)	Osseo
Address	City

9. Reference Sources

100 Year History of the City of Osseo: Osseo Centennial, 1875-1975. Souvenir Centennial Booklet. Osseo: Osseo Centennial Committee, 1975.

AKAY Consulting Postcard Collection. Minneapolis, MN.

Atlas of Hennepin County, Minnesota. Minneapolis, MN: Hennepin Atlas and Publishing Co., 1913.

City of Osseo. Village Council Meeting Minutes & Vertical Files. Osseo, MN.

Foster, Jim. Towering Over America: The 100 Year History of Pitt-Des Moines, Inc., Pitt-Des Moines, Inc., 1992.

Hazlehurst, J.N. Towers and Tanks for Waterworks. The Theory and Practice of Their Design and Construction. New York: John Wiley & Sons, 1907.

Hudson, Horace Bushnell. A Half Century of Minneapolis. Mpls., MN: Hudson Publishing Co., 1908.

Map of Hennepin County, Minnesota, 1873, St. Paul, MN: Geo, B. Wright & G. Jay Rice, Pub., 1873.

Mathis, Gregory R. "Steel Water Towers Associated With South Dakota Water Systems, 1894-1967: An Historic Context." Prepared for South Dakota State Historical Society. St. Paul, MN: The 106 Group, 2012.

McDowell, Alexa. "Elk River Water Tower." National Register of Historic Places Nomination. December 12, 2011.

Speng, Ronald E. "They Didn't Just Grow There – building Water Towers in the Post-War Era." Minnesota History [Winter 1992]: 131-141.

Ziebarth, Marilyn. "Minnesota Tower on the National Register of Historic Places." Minnesota History [Winter 1992]: 142-144.

Internet Sources

EBAY.com. Last accessed 02/28/2015).

Minnesota Communities Data. www.lakesnwoods.com. Last accessed 02/24/2015.

Minnesota Historical Society, National Register of Historic Places. http://nrhp.mnhs.org, Last accessed 02/28/2015.

Topographic Map. http://store.usgs.gov. Accessed 02/11/2015.

Minnesota Department of Health. "A Look at Water Towers." http://www.health.state.mn.us/ divs/eh/water/com/waterline/featurestories/watertowers.html. Accessed 02/21/2015.

Minnesota Historical Society Collections Online (Historic images). http://greatriversnetwork.org/ index.php?brand=cms&q=water+tower. Last accessed 02/27/2015.

10. Geographical Data

Site Coordinates: 45.120504, -93.402918

TYPOLOGIES

WATER TOWER TYPOLOGIES

The use of the hemispherical bottom water tower falls with a continuum of the development of the municipal water system; while dominating the industry for nearly fifty-years the hemispherical bottom form was neither the first nor the last in the evolution of the water tower.

The *Flat Bottom* is the earliest American form utilized for elevated water tanks. Such tanks, commonly associated with railroad lines, were generally wood construction – both tank and tower. However, PDM's predecessor firm, Jackson & Moss, constructed a 55,000-gallon wood tank on a steel tower in LaPorte City, Iowa in 1896. The company also erected a flat bottom steel tank on a brick tower in Correctionville, Iowa in 1915. As one would expect, extant examples of the flat bottom type are rare; the Elysian Water Tower at, Minnesota (formerly listed on the National Register of Historic Places) was razed in 1989. A flat bottom with a wood tank in Stewart, Minnesota was replaced in ca.1920 by a hemispherical bottom, which remains today. The survey also found examples of the type were historically used in Anoka, Blooming Prairie, Carver, Cosmos, Elmore, New Prague, Nicollet, and Princeton (all non-exant). Flat bottom, steel tank water towers remain in Beardsley and Lindstrom.

TYPOLOGY 1: FLAT BOTTOM (ca.1870-1890s)



(SOURCE: http://www.loc.gov/pictures/item/mn0103.photos.091440p/resource/. Accessed 03/02/2015.)


As the above image of the Elysian Water Tower at Le Sueur, MN (razed 1989) illustrates, early water towers (in this case, wooden) utilized a flat bottom. In the 1890s, that form gave way the hemispherical tank.

TYPOLOGY 1: FLAT BOTTOM (Elevated)



(SOURCE: http://reflections.mndigital.org/cdm/singleitem/collection/mcc/id/76/rec/7. Accessed 03/02/2015.)

The ca.1900 wood, flat bottom elevated tank at Stewart, Minnesota.



(SOURCE: https://c2.staticflickr.com/4/3581/3334919542_7029b6de7f_b.jpg. Accessed 02/02/2015.)

Stewart's current hemispherical water tower, which replaced the flat bottom tank in ca.1920, remains in use.

TYPOLOGY 1: FLAT BOTTOM



(SOURCE: http://reflections.mndigital.org/cdm/singleitem/collection/nico/id/3410/rec/1. Accessed 03/01/2015).

The towers at Nicollet, Minnesota (ca.1908): flat bottom, wood tank at left and hemispherical bottom at right.

TYPOLOGY 2: HEMISPHERICAL BOTTOM (1890s-ca.1940)

The *Hemispherical Bottom* was considered the standard of the industry from the late 1890s to about 1940; the Osseo Water Tower is an example of the hemispherical bottom. The hemispherical form had the significant advantage of reducing stresses. Further, the tank's shape made securing it to the tower easier and provided ready access for ongoing maintenance. The form was also thought to be more pleasing to the eye. Hemispherical tanks with a capacity of over 50,000-gallons (a 100,000-gallon elevated tank being considered large through ca.1910) typically had a conical roof of light, steel-plate and a projecting eave. A flagstaff was often used both as ornamentation and to provide rigidity to the roof. Ladders were recommended to run along one of the legs beginning near the ground and extending to the roof. Such ladders required steel clip connections at regular intervals. The balcony provided access to the tank but, just as importantly, acted as a support girder (often referred to as a stiffener) around the perimeter of the tank. Design guidelines recommended that plate steel with drain holes be utilized for the balcony deck rather than wood.

The task of painting the water tower required considerable effort; the proper finish reduced maintenance and assured the longevity of the structure. Beginning with a clean surface was paramount, followed by a primer and a finish coat. Red lead oxide, lampblack, and linseed oil were the primary elements of the paint primer with asphaltic varnish used as the finish coat. Most water towers of the period sported a silver tower and tank, black lettering, and a red roof.



(SOURCE: AKAY Consulting , Floodwood, MN, September 2014)

The hemispherical bottom water tank was the dominant form utilized from the 1890s through ca.1940. The major companies active in water tower construction developed some variations on the hemispherical form. In the mid-1920s, the Pittsburgh-Des Moines Steel Company (now PDM) began using what they termed an elliptical bottom; by diminishing the elongation of the tank form, the overall height of the tower could be lessened. The structure was otherwise the same as a hemispherical tower, utilizing laced channel columns and a cone roof.

TYPOLOGY 2: HEMISPHERICAL BOTTOM



(SOURCE: AKAY Consulting, Floodwood, MN, September 2014)

The tank's riveted construction is seen this detail view of the hemispherical bottom.



(SOURCE: AKAY Consulting, Wanamingo, MN, January 2015)

The hemispherical at Wanamingo, with its historic paint scheme, stands in a prominent location overlooking the historic commercial area.

TYPOLOGY 2: HEMISPHERICAL BOTTOM



(SOURCE: mnhsonlinecollection.org. Accessed 02/27/2015)

Although proportionately varied from the typical hemispherical, the Robbinsdale water tower (extant) is of hemispherical bottom type.

TYPOLOGY 3: DOUBLE ELLIPSOIDAL (1930s-present)

The *Double Ellipsoidal* was introduced in the 1930s in response to the demand for larger capacity tanks. Like the hemispherical type, double ellipsoidal water tanks were first constructed using rivets. Beginning during the World War II era, double ellipsoidal tanks more commonly utilized welded construction. The examples illustrate the variation in appearance of the double ellipsoidal tank, reflecting the tanks wide capacity range (50,000 to 500,000 gallons). The type is the most widely seen of those constructed in the post-war era.



(SOURCE: AKAY Consulting Postcard Collection)

As the hemispherical replaced the earlier flat bottom water towers, the hemispherical form was supplanted by the double ellipsoidal. That change is illustrated in this image of the towers in Albert Lea, Minnesota – while the double ellipsoidal (near center) remains in use today, the hemispherical (at left) is non-extant.

The following examples illustrate the variation in appearance of the double ellipsoidal tank, reflecting the tanks wide capacity range (50,000 to 500,000 gallons).

TYPOLOGY 3: DOUBLE ELLIPSOIDAL



(SOURCE: AKAY Consulting, Medina, MN, September 2014)

The double ellipsoidal in Medina is relatively small in scale and capacity. Still, its height makes it an attractive spot for the collocation of telecommunications antennae.



(SOURCE: AKAY Consulting, Big Lake, MN September 2014)

TYPOLOGY 3: DOUBLE ELLIPSOIDAL



(SOURCE: AKAY Consulting, Plymouth, MN September 2014)

Plymouth has four water towers, two of which are categorized as double ellipsoidal in form. The tower in the top image dates to 1961.

TYPOLOGY 4: SPHEROID ELEVATED TANK - TOROSPHERICAL - (ca.1945-present)

The *Spheroid* elevated water tank (a sub-type of which is the *Torospherical*) was introduced post-war and, given its large capacity (2,000,000 gallons), is common in large communities and urban areas. Both the Chicago Bridge and Iron Company and Pittsburgh-Des Moines developed large capacity spheroid tanks. A spheroid tank is comprised of plates of variable curvature with no vertical shell, with plates in tension requiring two sets of supports. As a result, the form can be identified by the use of a large center standpipe with slender outer columns and wind bracing.




(SOURCE: http://www.myfurnaceandac.com/images/brooklynpark_watertower_original.jpg. Accessed 02/20/2015)



(SOURCE: http://mw2.google.com/mw-panoramio/photos/small/16344293.jpg. Accessed 03/01/2015)

TYPOLOGY 5: SPHEROID ELEVATED TANK – PEDESTAL SPHERE (ca.1945-present)

The *Pedestal Sphere* came into use with the development of welded technology. Both the Chicago Bridge and Iron Company and the Pittsburgh-Des Moines Company developed this type of spherical tank with capacities of up to 200,000 gallons set on a supporting cylinder enclosing the standpipe. As the examples show, the welded design allowed for considerable variation in the shape of the tank. The pedestal sphere, along with the more economical water ball, replaced the previously dominant hemispherical and elliptical bottom forms.



(SOURCE: http://1.bp.blogspot.com/-qMBuOzQgXjs/UDPImqZzorI/AAAAAAABJ8/mY6ySKKQOIE/s1600/Dual+Water+towers+by+Plaster.jpg. Accessed 02/28/2015).

As the image above illustrates, the community of Brandon replaced their ca.1915 hemispherical water tower with an elevated spheroid – the process of constructing the new tower was captured in this image from August of 2012, with the older tower removed shortly thereafter. As the following examples show, the welded designs allowed for considerable variation in shape. The "spaceship" form (like the new tower at Brandon) is now a common element on the Minnesota horizon.

TYPOLOGY 5: SPHEROID ELEVATED TANK – PEDESTAL SPHERE



(SOURCE: AKAY Consulting, Annandale, MN, September 2014)



(SOURCE: http://www.mikiemetric.net/USAPics/Water%20Towers/BlaineDonutTower.jpg. Accessed 03/02/2015)

TYPOLOGY 5: SPHEROID ELEVATED TANK – PEDESTAL SPHERE



(SOURCE: http://smartdrycarpetcleaning.com/wp-content/uploads/2014/02/arlington.jpg. Accessed 02/25/2015)



(SOURCE: http://www.mikiemetric.net/USAPics/Water%20Towers/BlaineDonutTower.jpg. Accessed 02/25/2015)

TYPOLOGY 6: WATERBALL (ca.1945-present)

Like the pedestal sphere, the *Water Ball*, was a post-war era development. The small tank set on slender posts, was more economical that the pedestal sphere, but its small capacity limited its use to small communities.



(SOURCE: AKAY Consulting, 2009-2010)

The water ball saw limited use and no Minnesota examples were identified in the present survey. Both of those seen above are located in Iowa.

TYPOLOGY 7: HYDROPILLAR (ca.1990s - Present)

The *Hydropillar* was developed and patented by PDM in 1962. The hydropillar has a large diameter fluted standpipe supporting a tank with a vertical shell and ellipsoidal bottom and top. The form allowed for a wide range of capacity tanks and created a base that doubled as an enclosed space commonly utilized for storage. As the example shows, a large door at the base provides access to the interior. This tower type is quickly becoming the dominant form in the Metropolitan area – its ability for large capacity storage (a number identified during the survey have capacities in excess of 1,000,000-gallons) make it useful to city's facing an ever-increasing population.



(SOURCE: AKAY Consulting, St. Michael, MN, September 2014)



(SOURCE: AKAY Consulting, Plymouth, MN, September 2014)

TYPOLOGY 8: NOVELTY



(SOURCE: http://media-cache-ec0.pinimg.com/736x/e4/73/21/e47321da4c3a115a6e2ac7a18368b3e9.jpg. Accessed 02/28/2015).



(SOURCE: http://blog.lib.umn.edu/crd/rural_design/Lindstrom.jpg. Accessed 02/20/2015).

The towers at Rochester (top) and Lindstrom are, perhaps, Minnesota's most widely recognized water towers. Worth noting ... the paint scheme of the Lindstrom tower post-dates the flat bottom tower by decades; the change coming after the tower was decommissioned.

TABLE OF MINNESOTA WATER TOWERS SURVEYED

	TOWN	MIL OSS			HISTORIC IMAGE	WATER TOWER(S)	DATES (S)	CITY CONTACT
		<50	<100	>100				
001.	Ada			239	Hemispherical Downloaded	Hemispherical NON-EXTANT		Public Works 218-784-5537
						Elevated Spheroid		
002.	Albert Lea			112	Hemispherical AKAY Postcard (ca.1945)	Hemispherical NON-EXTANT Double-Ellipsoidal		Public Works 507-377-4325
						Elevated Spheroid		
003.	Albertville	17			None	Hydropillar		Public Works 763-497-3384
.004	Alexandria			118	Hemispherical Google Images	Hemispherical NON-EXTANT	1936	City 320-763-6678
						Double Ellipsoidal		
.005	Andover	14			None	Hydropillar		Public Works 763-755-8118
000	A	42			TT i i 1	Hydropillar-2	TT.1	
.006	Annandale	43			Hemispherical EBAY Postcard	Hemispherical NON-EXTANT Elevated Spheroid	Unknown	City 320-274-3055
.007	Anoka	6			EBAY Tower at Asylum x 2 (1): Flat-bottomed (1910s), Hemispherical (1940s)	Double Ellipsoidal Hydropillar		Public Works 763-576-2923
.008	Arden Hills	17			None	Hydropillar		
.008	Alden mins	17			None	Hemispherical EXTANT		
.009	Arlington		62		None	Elevated Spheroid, Novelty (Baseball)	1996	
.010	Baudette			293	Hemispherical Downloaded	Hemispherical EXTANT		Municipal Utilities 218634-2432
						Elevated Spheroid		
.011	Beardsley			182	Flat Bottom Downloaded	Flat Bottom EXTANT		
.012	Becker	32			None	Elevated Spheroid (1) Elevated Spheroid (2)		Jeremy Halvorson, Water 763-262-4331
.013	Belle Plaine	46			Hemispherical	Hemispherical	ca.1907	City
.013		-10			EBAY Postcard	NON-EXTANT	<i>cu.1707</i>	952-873-5553

						Elevated Spheroid		
						Elevated Spheroid-2		
.014	Big Lake	27			None	Double Ellipsoidal		Municipal water (763) 263-2268
						Elevated Spheroid		(103) 203 2200
							2001	
.015	Bird Island		96		None	Hemispherical	2001	Public Works
						EXTANT		320-365-3444
.016	Blaine	12			None	Double Ellipsoidal (modified) (1,000,000 gal.)		Public Works 763-785-6165
						Elevated Spheroid (mushroom) (1,000,000 gal.)		
						Hydropillar (1,000,000		
						gal.)		
						Hydropillar (2,000,000 gal.)		
.017	Blooming		97		Flat Bottom	Flat Bottom		City Hall
	Prairie				(ca.1900)	NON-EXTANT		507-583-7573
					Downloaded			
						Hemispherical		
					None	EXTANT		
.018	Braham		52		None	Hemispherical		
.018	Dialialli		32		INOILE	NON-EXTANT		
						Elevated Spheroid		
.019	Brandon			145	None	Hemispherical		Douglas County
						NON-EXTANT		Public Works
						Elevated Spheroid		320-762-2999
						(Spaceship)		
.020	Breckenridge	1	1	187	Hemispherical	Hemispherical		Public Works
-					EBAY Postcard	NON-EXTANT?		218-643-5719
						Double Ellipsoidal		
.021	Brooklyn	6			None	Double Ellipsoidal		
	Center					-		
.022	Brooklyn Park	3			None	Double Ellipsoidal		
.023	Buffalo	26	1	<u> </u>	None	Hemispherical		City
						NON-EXTANT		763-682-1001
						Elevated Spheroid (1)		
						Elevated Spheroid (2)		
						Double Ellipsoidal (1)		
						Double Ellipsoidal (2)		

.024	Buffalo Lake		82		None	Flat Bottom EXTANT		
.025	Buhl			206	None	Hemispherical EXTANT		
.026	Cambridge	40			None	Double Ellipsoidal		Water (763) 689-1800
.027	Cannon Falls		58		None	Hydropillar Hydropillar		Public Works
								507-263-4626
.028	Canton			151	None	Hemispherical EXTANT		None
.029	Carver	32			Flat Bottom Downloaded	Flat Bottom (Railroad) EXTANT Elevated Spheroid		Public Services 952-448-2290
.030	Country			113	None	_	1912	
.030	Cayuna			115	None	Hemispherical EXTANT National Register Listed	1912	
.031	Champlain	5			None	Hydropillar		Public Works 763-421-2820
.032	Chisago City	38			None	Hydropillar		Public Works 651-257-4162
.033	Chisholm			209	Hemispherical Downloaded	Hemispherical NON-EXTANT		Public Works 218-254-7920
						Elevated Spheroid (Spaceship)		
.034	Clara City			115	Hemispherical EBAY Postcard	Hemispherical NON-EXTANT	Unknown	City 320-847-2142
						Elevated Spheroid	ca.2000	
.035	Clear Lake	41			None	Elevated Spheroid	1978	
.036	Clearwater	41			None	Elevated Spheroid (1)	2-2003	Public Works 320-558-2233
.037	Cloquet			137	None None	Elevated Spheroid (2) Hemispherical NON-EXTANT Downloaded		Public Works 218-879-7762
						Hydropillar		
.038	Cokato	44			None	Hemispherical NON-EXTANT		Public Works (320) 286-2327
						Hydropillar		
						Double Ellipsoidal		
.039	Cold Spring		63		Hemispherical Under Construction	Hemispherical NON-EXTANT		Public Works 320-685-3524
					AKAY Postcard	Elevated Spheroid		City 320-685-3653
					- 0000010	Elevated Spheroid-2		20 000 5005
.040	Columbia Heights	11			None	Elevated Spheroid		Public Works 763-706-3700

.041	Coon Rapids	10			None	Hydropillar		Public Works
	e con rapido	10						763-767-6462
.042	Corcoran	10			None	None		Public Works 763-420-2652
.043	Cosmos		81		Flat Bottom (WPA) nnhsonline.org	Flat Bottom NON-EXTANT		Public Works 320-877-7345
						Elevated Spheroid (Spaceship)		
.044	Crosby			110	None	Hemispherical EXTANT National Register Listed	Unknown	
.045	Crystal	9			None	Unknown		Public Works 763-531-1166
.046	Danube			111	None	Hemispherical EXTANT Downloaded		Public Works 320-826-2563
.047	Darwin		55		None	Double Ellipsoidal		
.048	Dassel		50		None	Hemispherical NON-EXTANT		Public Works 320-275-2454
						Elevated Spheroid		
.049	Dayton	13			None	Hydropillar		Public Works 763-427-3224
.050	Deerwood			106	None	Hemispherical EXTANT National Register Listed	1914	
.051	Delano	24			None	Hydropillar	2002	Public Works 763-972-0580
.052	Duluth			154	None	Flat Bottom (Fitger's)		105 712 0000
.053	Dundas		57		None	Double Ellipsoidal Hydropillar		City Hall 507-645-2852
.054	East Bethel	24			None	Elevated Spheroid		Public Works 763-367-7876
.055	Eden Prairie				None	Hydropillar		100 001 1010
.056	Eden Valley		65		None	Hemispherical EXTANT		Public Works 320-453-5252 No Answer
.057	Elk River	19			Hemispherical AKAY Consulting	Hemispherical EXTANT National Register Listed		Municipal Utilities (763) 441-2020
.058	Elko	46			None	Pedestal Tower Elevated Spheroid (Elko)		
.059	Elmore			138	Flat Bottom AKAY Postcard	Flat Bottom NON-EXTANT		City Clerk 507-943-3236
						Hemispherical		

						NON-EXTANT		
						Elevated Spheroid		
0.60				101		(Spaceship)		D 11' W/ 1
.060	Eveleth			191	None	Hemispherical NON-EXTANT		Public Works 218-744-7504
						Double Ellipsoidal		
						EXTANT		
.061	Fairfax		99		Hemispherical	Hemispherical	ca.1911	City
					Reflections.mn	NON-EXTANT		507-426-7255
					digital.org			
						Elevated Spheroid		
0.60						(Spaceship)		
.062	Farmington	44			None	Hydropillar		
.063	Floodwood			155	None	Hemispherical		City Hall
0.64						EXTANT		218-476-2751
.064	Foley		52		Hemispherical	Hemispherical		Public Works
					MNHS.org	NON-EXTANT		320-968-4082
						Double Ellipsoidal		
.065	Freeport		77		None	Hemispherical		Public Works
.005	recpon				110110	EXTANT		320-836-2112
								520 050 2112
						Elevated Spheroid		
						(Spaceship)	2012	
.066	Fridley	10			None	Double Ellipsoidal		Public Works
						- • • • • • • • • • • • • • • • • • • •		763-572-3566
						Hydropillar		
.067	Gaylord		72		None	Hemispherical	1917	Public Works
	5					EXTANT		507-317-4566
						Elevated Spheroid	1990	
.068	Golden	10			None	Double Ellipsoidal	1962	Public Works
	Valley							763-593-8030
0.57						TT		
.069	Good		99		None	Hemispherical		City
	Thunder					EXTANT		507-278-3730
.070	Goodhue		77		None	Hemispherical		Public Works
.070	Goodinge		· /		INOIIC	EXTANT?		651-923-4310
								051-725-4510
						Elevated Spheroid	2007	No Answer
.071	Graceville		1	168	None	Hemispherical		City Hall
						EXTANT		320-748-7911
.072	Greenfield	16			None	Elevated Spheroid		Public Works
•	1							Jeremy Ketcher:
			1					jketcher@ci.greenfi
					1	1		eld. mn.us
073	Hamburg		51		None	Hemispherical		
.073	Hamburg		51		None	Hemispherical		
.073	Hamburg		51		None	Hemispherical EXTANT		
		20	51			EXTANT		Public Works
.073	Hamburg Ham Lake	20	51		None			Public Works 763-235-1672
		20	51			EXTANT		Public Works 763-235-1672 City Hall: 651-437-

.076	Hanover	17			None	Hydropillar		Public Works: Scott Vogel 763-497-3777
.077	Harmony			146	None	Hemispherical EXTANT		City 507-886-8122
.078	Hinckley		81		Hemispherical EBAY Postcard	Hemispherical NON-EXTANT		City 320-384-7491
						Double Ellipsoidal		
						Elevated Spheroid	2003	
.079	Hopkins	14			None	Double Ellipsoidal Stand Pipe		Public Works 952-939-1382
						_		
.080	Howard Lake	38			None	Elevated Spheroid		Current: Municipal water (320) 543- 2318
.081	Hugo	25			None	Elevated Spheroid Hydropillar		Public Works 651-762-6326
.082	Independence	27			None	Unknown		City
.083	Ironton			111	None	Hemispherical EXTANT National Register Listed	1913	763-479-0527
.084	Isanti	35			None	Hydropillar		Current: City of Isanti (763) 444- 5512
.085	Janesville		89		Hemispherical AKAY Postcard	Hemispherical NON-EXTANT Elevated Spheroid	2002	Public Utilities 507-234-5110
.086	Jeffers			148	None	Hemispherical EXTANT	2002	City 507-628-4242
.087	Jordan	40			None	Double Ellipsoidal Hydropillar		Public Works 952-492-2535
						Hydropillar -2		
.088	Kasson		93		Elevated Tank Postcard	Elevated Tank Stone base EXTANT National Register Listed	1895	Public Works 507-634-7602
						Double Ellipsoidal		
.089	Kelliher			243	None	Elevated Spheroid Hemispherical EXTANT		City Hall 218-647-8470
.090	Kellogg		107		None	Hemispherical		City

						NON-EXTANT		507-767-4953
001	77 11			100	YY · 1 · 1	Elevated Spheroid		
.091	Kerkhoven			123	Hemispherical MNHS Online	Hemispherical NON-EXTANT?		
.092	Kimball		55		None	Double Ellipsoidal		City Hall 320-398-2725
.093	LeRoy			137	None			City Hall 507-324-5707
.094	Lindstrom	41			Flat Bottom	Flat Bottom - Novelty		City Hall
					EBAY Postcard	Elevated Spheroid		651-257-0620
.095	Lino Lakes	19			None	Hydropillar		City Hall 651-982-2400
						Hydropillar -2		
.096	Little Canada	22			None	Hydropillar		Public Works 651-766-4049
.097	Long Lake	19			None	Elevated Spheroid		Public Works 952-476-2855
.098	Lonsdale	48			None			Public Works
								507-744-2397
.099	Loretto	17			None	Unknown		City 763-479-4305
.100	Mahtomedi	27			None	Elevated Spheroid-1		Public Works
						Elevated Spheroid-2		651-773-9730
						Elevated Spheroid-3		
.101	Maple Grove	7			None	Hydropillar		
.102	Maple Lake	37			None	Hydropillar		Public Works 320-963-3738
.103	Maple Plaine	24			None	Elevated Spheroid		Public Works 612-490-5828
.104	Marble			177	None	Hemispherical		Greenway Township
						EXTANT		Office 218-247- 7318
.105	Medina	15			None	Hemispherical		City Hall
						NON-EXTANT		763-473-4643
						Double Ellipsoidal		
.106	Milaca	50			Hemispherical	Hemispherical		Public Works
					MNHS Online	EXTANT		320-983-6547
						Hydropillar		
.107	Milan			131	None	Hemispherical	1924	City
.107	winan			131	none	NON-EXTANT	1924	320-734-4411
.108	Minnetrista	28	1		None	Double Ellipsoidal		Public Works
						Hydropillar		952-446-1660
.109	Montgomery		57		None	Hydropillar		Public Works 507-364-5017
.110	Monticello	24			Double	Double Ellipsoidal		Municipal water

					Ellipsoidal Google Images	NON-EXTANT		763-295-2711
						Hydropillar		
.111	Montrose	30			None	Double Ellipsoidal		Public Works 763-575-7422
						Elevated Spheroid		105-515-1422
.112	Mora		64		Hemispherical EBAY Postcard	Hemispherical NON- EXTANT	ca.1906	City Hall 320-679-1511
						Double Ellipsoidal NON-EXTANT?		
						Hydropillar		
.113	Morris			154	Hemispherical	Hemispherical NON-		City Hall
					Postcard	EXTANT		320-589-3141
.114	Mound	25			None	Hydropillar Elevated Spheroid		Public Works
.114	Moulia	23			INOILE	Elevated Spherold		952-472-0614
.115	Mounds View	15			None	Hydropillar		Public Works 763-717-4050
.116	Murdock			127	None	Hemispherical		City Hall
.117	New Market	46			None	EXTANT Elevated Spheroid		320-875-2112
110	N. D.	50						D 11' W 1
.118	New Prague	50			Flat Bottom EBAY Postcard	Flat Bottom NON-EXTANT		Public Works 952-758-4401
						Elevated Spheroid		
						Elevated Spheroid-2		
.119	North Branch	45			None	Elevated Spheroid		Public Works 651-674-8493
.120	Northfield		56			Double Ellipsoidal		Public Works 507-645-3015
						Elevated Spheroid		507-045-5015
.121	Norwood- Young	47			None	Double Ellipsoidal		Public Works 952-467-1830
	America					Elevated Spheroid		202 107 1000
						Hydropillar		
.122	Oak Grove	19			None	Unknown		Public Works 763-434-1441
.123	Orono	21			None	Hydropillar		Public Works
.124	Osakis			106	None	Hemispherical		952-249-4670 Public Works
.124	U SURIS					EXTANT		320-859-2150
107	0	17			News	Elevated Spheroid		Cit Hall
.125	Otsego	17			None	Hydropillar		City Hall 763-441-4414
.126	Plymouth	10			None	Double Ellipsoidal	1961	
		1	1	1	1	El Spheroid	1	

						Torospherical		
						Torospherical-2		
						-		
107	D	26				Hydropillar		
.127	Princeton	36			Flat Bottom EBAY Postcard	Flat Bottom NON-EXTANT		City Hall 763-389-2040
						Double Ellipsoidal		
						Elevated Spheroid		
.128	Prior Lake	32			None	Torospherical		Public Works
						Hydropillar		952-447-9894
.129	Randolph		55		None	Double Ellipsoidal		
.130	Richfield	21			None	Torospherical		Public Works 612-861-9792
.131	Richmond		68		None	Hemispherical		City Hall
.191	Richmond		00			EXTANT		507-263-3797
.132	Robbinsdale	7			Hemispherical MNSH Online	Hemispherical (Modified) EXTANT	ca.1935	Public Works 763-531-1202
						Double Ellipsoidal		
.133	Rochester			101	None	Novelty – Ear of Corn (Libby Foods Plant)		Public Works 507-328-2400
						Torospherical		
.134	Rockford	19			None	Double Ellipsoidal	1955	Public Works
						Elevated Spheroid		
						Hydropillar	1983	
.135	Rockville		58		None	Double Ellipsoidal		Public Works 320-251-5836
10.5	-					Elevated Spheroid		
.136	Rogers	9			None	Elevated Spheroid		Public Works 763-428-8580
						Hydropillar		
.137	Rush City		58		None	Elevated Spheroid		City Hall 320-358-4743
1.2-			ļ			Elevated Spheroid-2		
.138	Scandia	38			None	None		City Hall 651-433-2274
.139	Shakopee	30			None	Hydropillar		Public Works 952-233-9550
.140	Shorewood	24			None	Elevated Spheroid		Public Works 612-861-9172
.141	Silver Lake		55		None	Hemispherical EXTANT		City Hall 320-327-2412
.142	South Haven	48			None	Double Ellipsoidal		City Hall

								320-236-2424
.143	24	23. 7			None			City Hall 952-471-9051
.144	St. Francis	22			None	Elevated Spheroid		Public Works 763-753-9881
						Hydropillar		
.145	St.Louis Park	14			None	Stand Pipe (Nordic		City
						Ware)		952-924-2500
						Double Ellipsoidal		
						Double Ellipsoidal-2		
						Hydropillar		
						Hydropillar-2		
.146	St. Michael	16			None	Hydropillar Hwy 19		Current: Joint Water
						(Main St), N end, es.		Board (763) 497- 3611
.147	Stacy	37			None	Elevated Spheroid		City Hall 651-462-4486
.148	Starbuck			123	Hemispherical	Hemispherical		City Hall
					MNHS.org	NON-EXTANT		320-239-2525
						Ground Tank		
.149	Stewart		75		Flat Bottom Postcard	Flat Bottom NON-EXTANT	ca.1900	City 320-562-2518
						Hemispherical	ca.1920	Maintenance
1.50				115		EXTANT	1010	320-562-2432
.150	Trommald			115	None	Hemispherical EXTANT	1918	City Hall 218-546-6543
						National Register		218-340-0343
						Listed		
.151	Vadnais Heights	22			None	Elevated Spheroid		Public Works 651-204-6051
.152	Vermillion	47			None	Elevated Spheroid (Spaceship)		City Hall 651-437-8163
.153	Verndale			133	None	Hemispherical		City Water
						EXTANT		218-445-5400
.154	Vernon Center			105	Hemispherical EBAY Postcard	Hemispherical EXTANT		City Hall 507-549-3240
.155	Victoria	29			None	Elevated Spheroid		Public Works
								952-443-4210
.156	Wabasso			134	Hemispherical EBAY Postcard	Hemispherical NON-EXTANT		City 507-342-5519
.157	Waconia	36			None	Hemispherical EXTANT		City Hall 952-442-2184
.158	Wanamingo		73		None	Hemispherical		Public Works
1.50	XX7 1			220	.	EXTANT		507-259-9200
.159	Warroad			330	Hemispherical EBAY Postcard	Hemispherical NON-EXTANT		City Water 218-386-1873
						Double Ellipsoidal		
.160	Watertown	34			None	Double Ellipsoidal		City Hall
.161	Watkins		61	+	Hemispherical	Hemispherical		952-955-2681 Public Works
.101	w atkins		01		nemispherical	пеннярпенса		PUDIIC WORKS

				MNHS Online Collection	EXTANT	320-764-6400 No Answer
.162	Waverly	33		None	Elevated Spheroid	Public Works 763-658-4217
.163	Wayzata	16		None	Double Ellipsoidal	Public Works 952-404-5360
.164	Wheaton		170	Hemispherical EBAY Postcard	Hemispherical NON-EXTANT Elevated Spheroid	City Hall 320-563-4110
.165	Winsted	42		None	Elevated Spheroid	City Hall 320-485-2366
.166	Wykoff		134	None	Flat Bottom EXTANT?	City Hall 507-352-4011
.167	Wyoming	33		None	Elevated Water Ball	Public Works 651-462-0580
.168	Zimmerman	28		None	Elevated Spheroid	Public Works 763-856-4088

.

PROJECT PRESS



Mother-daughter duo works to save Osseo water tower



There's something about Osseo that drew Kathleen Gette back.

"This is my home. I was born and raised here," says Gette. "I loved coming back and I bought the home I grew up in. It was the best decision I've ever made."

Her childhood home hasn't changed too much and Gette doesn't want the view out her front window to change either. She can see the Osseo water tower and hear its siren sound at noon and 6 p.m. It's part of the small-town charm that she loves about her hometown.

"It's a landmark. It's an icon," says Gette, who is now leading a mission to save the tower. "I would be personally devastated if it was torn down."

The water tower hasn't actually held water in years, but is a very visible and identifiable part of the city's skyline. It is on the city's logo and banners. Now, it needs costly repairs that raise questions if the tower is worth saving.

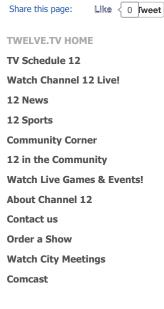
Gette and her daughter, Lauren Bowe, believe it is and nearly 1,500 followers of their Facebook group Save the Osseo Water Tower are keeping up with their progress. They also make buttons and magnets to sell online to raise awareness.

But perhaps most importantly, Gette, who is a grant writer, is working on paperwork to get the tower recognized by the Minnesota Historical Society. Currently, a grant funded research on the historical significance of the tower. The report is expected to be finished in early spring.

Expensive repairs

Repairing the tower will not be cheap. Removing the lead paint and replacing rusted-out parts could cost hundreds of thousands of dollars. Riley Grams, Osseo's city planner, says it's money the small town doesn't have.

"The Osseo water tower is extremely important here in Osseo," says Grams. "What we're trying to do is save the water tower. It needs repairs and those are expensive repairs, but we're trying to save it as best we can using non-tax dollars from the city."



Finding money to save the structure that doesn't include taxpayer dollars strikes a chord with Osseo citizens.

"It's nice that it's here, but I can't see spending money because Osseo is a town of a lot of retired people," says Rose Lavallee. "Many of us seniors are on a fixed income and there's no way anybody can afford another tax."

Kathleen Gette insists if the tower gets the appropriate historical status, it can be saved without using taxpayer dollars. She's donating her time to make it happen, perhaps showing that Osseo's small town charm doesn't rest in a landmark, but in people like her who want to save it.

"It's an emotional icon, I think," says Gette. "Osseo does have a certain identity and I think the tower is a big part of that."

Shannon Slatton, reporting <u>sslatton@twelve.tv</u> on Twitter: @sslatton

December 18, 2014

Channel 12 proudly serves the northwest suburbs of Minneapolis, Minnesota, including Brooklyn Center, Brooklyn Park, Crystal, Golden Valley, Maple Grove, New Hope, Osseo, Plymouth and Robbinsdale.

News tipline and viewer comments: 763-533-1710 News story ideas and comments: news@twelve.tv Sports story ideas and comments: sports@twelve.tv Community Calendar: calendar@twelve.tv Northwest Community Television - Channel 12 6900 Winnetka Avenue North Brooklyn Park, MN 55428 Main Phone: 763-533-8196

Copyright © 2015 Northwest Community Television. All Rights Reserved.



WEEKEND BREAK: Ty Pennington Interview | DeRusha Eats: Sea Change | 50 Shades ... Of Gravy?

Local

Osseo Bands Together To Save 100-Year-Old Water Tower

January 23, 2015 6:00 PM

Share {1.1k	10	5	View Comments	





John Lauritsen John Lauritsen is a reporter from Montevideo, Minn. He joined WCCO-... Read More

MINNEAPOLIS (WCCO) - The push is on to save one of the oldest water towers in the Twin Cities.

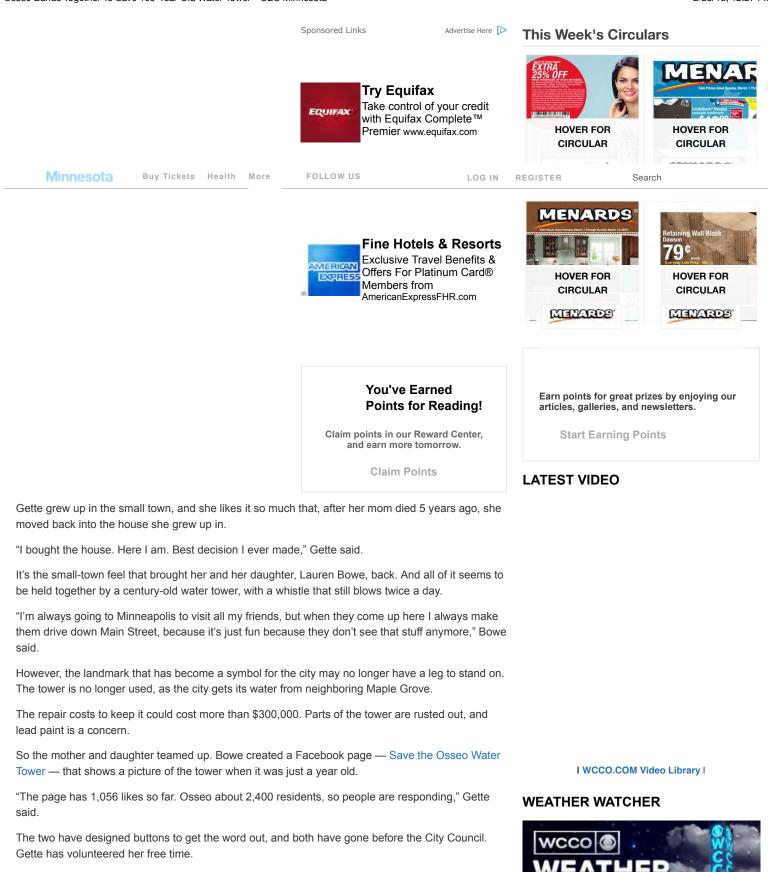
The Osseo water tower turns 100 years old this year, but it no longer serves as the city's main water source. The repairs needed to keep it would cost hundreds of thousands of dollars.

"I describe it as one square mile of paradise," Kathleen Gette said, talking about Osseo.

-ON SALE NOW-

Buy Tickets

twinsbaseball



A couple years ago she started a process to get the tower recognized by the National Registry of Historic Places, which could lead to grant funds to save and fix the tower.

She's using the present to fight for the past.



"I realized I'm not the only person that loves the tower. It's a part of my life. I grew up here. I've seen it, I can see it out my front window," Gette said. "Just the thought of losing it is devastating."

A historical consultant is currently writing a history of the water tower to submit to the Minnesota Historical Society in February. That will be key to see if the tower will have a chance to become part of the National Register of Historic Places.

Share {1.1k

10

5

View Comments

PROMOTED STORIES







4 Surgeries to Avoid (AARP)



OMG, Somebody Please Adopt These Gorgeous Animals (Petco)

The Unlikely

The Unlikely Revolution 3D Printing Caused (Spark)

WE RECOMMEND

Could We Finally See Major Snow Next Week?

Wayzata Mom Creates Plush Tooth Figure

This Week: Madonna Tumbles & Lupita's Dress Is Missing

5 Players Derrick Rose Can Look To For Inspiration

Man In Lake Superior Dog Photo Gets New Pet

1 Hurt In Minnetonka House Fire

LATEST GALLERIES





Oscars' Best And Worst Dressed 2015 Academy Awards



FOLLOW CBS MINNESOTA



Best Spring Break Vacation...

Kevin Garnett In The '90s

WCCO-TV CBS Minnesota		
Aaron Barth, Penny Grady and 128,179 others like this.		
Follow @WCCO 67.7K followers		
8+1		
Follow More Stations and Personalities		



PROMOTED STORIES

4 Surgeries to Avoid (AARP)

2 Teenagers Were Eager to Shovel Snow. Then the Police Paid a Visit. (The New York Times)

11 Awkward Bridesmaid Photos We Can't Begin To Explain (Photos) (PopFotos)

11 Things You Should Never Do Again After 50 (AARP)

Hall of Fame Athletes Who Shouldn't be There (RantSports)

The Surprising Location of the World's Fastest Zip Wire (Visit Britain - Countryside)









Recommended by

HOVEN FON CINCULAN





Subscribe

> Privacy **D** Add Disqus to your site

- Dara Moskowitz Grumdahl's Top 5 Pickle Recipes
- News Click: Adrian Peterson Suspension Overturned
- News Click: U of M Crime Alerts
- News Click: KG And The Timberwolves





TV SCHEDULE

Full Program Grid

7:00 PM	NCIS: Los Angeles
8:00 PM	48 Hours
9:00 PM	48 Hours
10:00 PM	WCCO 4 News at Ten
10:35 PM	WCCO 4 News at 10:35
11:05 PM	Life to the Max
11:35 PM	Storm Stories

Osseo to inspect old water tower targeted for Historical Registry

By Alicia Miller

August 2, 2012 at 9:27 am

The Osseo City Council debated if approving costs for an inspection of the city's water tower was a smart idea, during its Monday, July 23 meeting.

The council also heard about the signage for directions to the city as part of the Highway 169/County Road 30 project.

Finally, the council approved purchasing water meter reading equipment.

WATER TOWER INSPECTION

City administrator Douglas Reeder told the council cost estimates were in for the inspection of the city's water towers. Inspections would include checking the towers structural and coating conditions. The city would then be advised of any repairs and costs associated.

The Osseo Business Association and Council are interested in listing the water tower next to City Hall on the National Historical Registry. To move forward, the city first needs to know the structural stability of the tower.

Three price estimates were received for the inspection. Prices ranged from \$5,000 to \$18,292. The inspection will be paid for out of the Water Fund. Reeder said he recommended using the \$5,000 proposal from KLM Engineering, as that proposal also included inspecting the south water tower near County Road 81, which the city receives money from renting space for antennas.

Councilor Rick Weber asked if the city does the inspection, where does the council go from there. Public Services Director Randy Korfiatis said the inspection would identify any issues, like if the tank is sound or if it might just need paint. He added this would be a dry tank inspection, as the towers are not in use for water.

Weber added, "Also, we have to, if it was to make to the Historical Registry, then we have to start budgeting for upkeep and maintenance along the lines of that forever."

Mayor AI Lindquist said, "Maybe those aren't decisions we want to make now or ever. Maybe putting this on the Historical Register isn't the best move."

Councilor Duane Poppe noted, "I think it's good information we need. Maybe we need to do minor repairs to the [south tower] to keep the income coming in and this one is bad. We don't know until we have the information."

The council approved 4 to 0 the water tower inspection proposal from KLM Engineering, Inc. fro \$5,000. Councilor Mark Schulz was absent.

169/ 30 PLAN

REVIEW

The council also received the 99 percent plan review for the Highway 169 and County Road 30 project.

The proposed project would bridge 93rd Avenue over Hwy. 169 just to the north of current intersection. This project would consist of a half-diamond interchange, providing access to and from the south through loops in the northeast and northwest quadrants.

As part of the city's municipal consent approval for the road project back in April 2011, the city asked the Minnesota Department of Transportation (MnDOT) for several conditions regarding signage to Osseo.

The council approved MnDOT paying for five directional signs, at no cost to the city. The signs would include the following:

• "City of Osseo" exit sign at northbound Hwy. 169 at 85th Avenue N./Bottineau Blvd. This sign would be up no later than May 31.

• "City of Osseo" exit sign at southbound Hwy. 169 at 85th Avenue N./Bottineau Blvd. by no later than the completion of the interchange project or elimination of full access.

• "County Road 30" directional sign at southbound Hwy. 169 at 109th Avenue N. by no later than full-access elimination.

• "County Road 30" directional sign at westbound Hwy. 610 at West Broadway by no later than the full-access elimination.

• "County Road 30" directional sign at eastbound Hwy. 610 at Zachary Lane by no later than the full-access elimination.

The first sign has been installed at northbound Hwy. 169 and 85th Avenue N./Bottineau Blvd. The second through fourth signs are part of the 99 percent plan and will be permanently installed. The last sign mentioned is located outside of the project area, but MnDOT may plan to install the sign themselves when the time is appropriate, according to City Engineer Sarah Rippke.

Osseo city streets are also not designed as official detours during the Hwy. 169 and County Road 30 project. Construction is scheduled to begin in 2013.

Access to St. Vincent's Cemetery during stage one of construction will be routed on North Oaks Drive, as County Road 30 will be closed east of North Oaks Drive. During the second stage of construction, the cemetery, apartment buildings and school detour will be to Fifth Avenue N.E.

WATER METER

READING EQUIPMENT

In other action, the council approved purchasing water meter reading equipment (a computer) from Dakota Supply Group.

Administrator Reeder said the city currently uses a computer to read the water meters around town. This computer is about 13 years old.

Reeder said the new equipment is needed to reduce staff time and improve reading accuracy of the meters. He added the problems with the current reading system are getting worse and the support and repair for the current system are no longer available.

The city did a complete water meter conversion to electronic meters in 2003.

The cost for the new water meter reading equipment is \$13,199. There will also be a year maintenance cost of \$1,038.

Councilor Poppe asked if multiple source requests were sought. Korfiatis said the manufacture of the meter reading box is the only one that read the meters within the city.

"I was informed the last time around [meter reading], it took us about four days to read the metes," public works director Korfiatis said. "Normally, you should be able to boot it up, go out and read the meters... the whole process shouldn't take more an hour and a half to two hours. And we worked four different days on it and re-read [the readings]."

Councilor Weber asked if this was a budgeted item or an emergency item. Reeder said it wasn't, but the new computer would be paid for out of the water fund budget. He added this could be considered an emergency item.

Poppe added, "This is part of the reason why, in the last street project, why we didn't take all the cash out of the funds."

* StarTribune

Osseo debates fate of century-old water tower

November 5, 2014 - 11:48 PM

By Kelly Smith • kelly.smith@startribune.com

Drivers see Osseo's water tower branded with its name long before they even hit the small northwest metro city's border.

The tiny pointed-top tower is nearly 100 years old and one of the few of its kind left in Minnesota from the turn of last century. But with the aging structure in need of costly repairs, the town is divided on whether it should stay or be torn down.

"It's an icon of our town," said Kathleen Gette, who's trying to save it. "It's really a way for people to find the town."

Gette, who lives in her childhood home in view of the tower, is leading the effort to add Osseo's tower to the list of more than 20 Minnesota water towers now on the National Register of Historic Places, and will soon find out if it's eligible to make the list.

The tower, built in 1915, hasn't held water for years, but has become a landmark for the northwest metro town of 2,400 residents. On its American-flag-lined Main Street, an image of the water tower graces the welcome banners on streetlights. It's on City Hall and Police Department signs.

But now, the city says it needs an estimated \$500,000 in repairs to make it structurally safe and to remove lead paint.

It's also near some of the most significant redevelopment in the town in recent years. From more than 100 new apartments to a new police station, orange construction cones and fencing mark the changes closing in on the tower.

Some residents say the water tower isn't special enough, and that it's cheaper to tear it down, which would cost an estimated \$80,000.

"It's going to cost the city too much to maintain," said City Council Member Allan Hartkopf, who has lived in Osseo for 70 years. "It's a waste of money, as far as I'm concerned. You drive around the country and you see these everywhere."

Tower can 'still tell a story'

Compared with other water towers, like the "Witch's Hat" tower in



Lauren Bowe, 24, and her mother, Kathleen Gette, believe there's historical value in their town's old water tower. They are leading the effort to save the iconic structure and add it to the list of 11 Minnesota water towers on the National Historic Registry.

KYNDELL HARKNESS,



Kathleen Gette, left, and her daughter Lauren Bowe, 24, stood near the old water tower in Osseo.] (KYNDELL HARKNESS/STAR TRIBUNE) kyndell.harkness@startribune.com In Osseo, Min., Wednesday, November 5, 2014. With the help of her daughter Lauren resident Kathleen Gette is leading the effort to save the iconic structure and add it to the list of 11 Minnesota water towers on the National Historic Registry.

KYNDELL HARKNESS • kyndell.harkness@startribune.com Kathleen Gette, left, and her daughter Lauren,



Prospect Park or the Highland Park water tower in St. Paul, Osseo's is really utilitarian, said Denis Gardner, the National Register historian with the Minnesota Historical Society. Lauren Bowe, 24, and her mother, Kathleen Gette, believe there's historical value in their town's old water tower.

KYNDELL HARKNESS • kyndell.harkness@startribune.com,

"[But] there's not many of these left," he said of the water tower style commonly built in the late 1800s and early 1900s, adding that there probably are only six of this style in Minnesota. "This has become a rare kind of water tower. If you were going to be intellectually honest, you recognize history whether it's pretty or not. Some things can be really humble and still tell a story."

That's what Gette is hoping state and federal officials see in Osseo's water tower.

After the city gave approval, she wrote a grant application for money from the state Legacy Amendment. This summer, the city was awarded \$6,500 to hire a history consultant, Alexa McDowell. She helped Elk River get its 1920s water tower on the National Register in 2012. The two towers, she said, are probably the only ones left in a 50-mile radius of small metro-area towns.

"They used to be all over the place," she said.

'A way-finding tool'

The water towers didn't just hold water at one point; they also helped indicate the time period of a town's growth, often built next to factories or railroad facilities, McDowell said. Now, they've become a more noticeable town marker than a welcome sign.

"If we drive through the countryside in the Midwest, they're a way-finding tool," she said. "It's a sense of place."

Her report studying the water tower and its history is expected to be completed by February and sent to the Historical Society to review.

She said it has a strong case for being on the National Register, and if the state agrees, the city can decide whether to apply for another Legacy grant for a consultant to do a formal nomination. That would be reviewed by state and federal officials. If Osseo's tower makes the list, Gardner said, it would not only honor the building, but qualify the city for other grants that could help with needed improvements.

Gette says she just wants to make sure the towering structure doesn't disappear from Osseo's horizon as it reaches its 100-year mark.

"Most cities tear their old water towers down," she said, "but this has historical significance."

Kelly Smith • 612-673-4141

Twitter: @kellystrib

© 2014 Star Tribune